Trash Total Maximum Daily Load

for

Machado Lake in the Dominguez Channel Watershed



July 11, 2007

California Regional Water Quality Control Board Los Angeles Region 320 West Fourth Street, Suite 200 Los Angeles, California 90013

I.	INTRODUCTION	4
II.	PROBLEM STATEMENT	5
A.	Description of the Dominguez Channel Watershed	
B.	Climate Beneficial Uses of Machado Lake	
C. D.	Water Quality Objectives	
E.	Impairment of Beneficial Uses	
F.	Trash Impairments of Machado Lake	
III.	NUMERIC TARGET	12
IV.	SOURCE ANALYSIS	13
A.	Point Sources	13
B.	Nonpoint Sources	14
V.	LINKAGE ANALYSIS	15
VI.	WASTE LOAD AND LOAD ALLOCATIONS	15
A.	Waste Load Allocations	16
B.	Load Allocations	19
VII.	MARGIN OF SAFETY	21
VIII.	CRITICAL CONDITIONS	21
IX.	TMDL IMPLEMENTATION AND COMPLIANCE	21
A.	Implementation and Compliance for Point Sources	23
B.	Implementation and Compliance for Nonpoint Sources	26
C.	Coordinated Compliance	
D. E.	Non-Structural BMPsImplementation Schedule	
F.	Reasonably Foreseeable Environmental Impacts from TMDL Implementation	
Χ.	MONITORING	
XI.	FUTURE GROWTH	
XII.	COST CONSIDERATIONS	40
Co	st of Implementing Trash TMDL	41
XIII.	BIBLIOGRAPHY	47
XIV.	APPENDIX I	50
XV.	APPENDIX II	
XVI.	APPENDIX III	52
XVII.	DEFINITIONS	54

LIST OF FIGURES AND TABLES

FIGURE 1. MACHADO LAKE AND WILMINGTON DRAIN SUBWATERSHED	6
FIGURE 2. ISOHYETAL MAP OF RAINFALL INTENSITIES IN PORTIONS OF LOS ANGELES COUNTY.	7
FIGURE 3. PHOTO OF MACHADO LAKE NEAR BOAT HOUSE.	12
FIGURE 4. AREAS USED TO DETERMINE BASELINE WASTE LOAD AND LOAD ALLOCATIONS FOR POINT AND	
NONPOINT SOURCES TRASH AT MACHADO LAKE.	20
FIGURE 5. IMPLEMENTATION FLOWCHART FOR POINT SOURCES	26
FIGURE 6. IMPLEMENTATION FLOWCHART FOR NONPOINT SOURCES	29
Table 1. Beneficial Uses of Machado Lake	
Table 2. Storm Debris Collection Summary for Long Beach: Debris is measured in Tonnage. (Sign	
Hill 2006)	
Table 3. Average Combined Total Loads for Control Outfalls at 3 Litter Management Pilot Stu	
(LMPS) Sites	
Table 4 A Preliminary Baseline Waste Load Allocation for Weight and Volume for Freeways	
TABLE 5. MACHADO LAKE TRASH TMDL BASELINE WASTE LOAD ALLOCATIONS (GALLONS OF UNCOMPRESSE	
LITTER)	
TABLE 6. MACHADO LAKE TRASH TMDL BASELINE LOAD ALLOCATIONS (GALLONS OF UNCOMPRESSED LITTER	
Table 7. Point Source Responsible Jurisdictions – Machado Lake	24
Table 8. Nonpoint Source Responsible Jurisdictions – Machado Lake	27
Table 9. Full Capture Implementation Schedule	
Table 10. Minimum Frequency Assessment and Collection Implementation Schedule	
TABLE 11. TRASH MONITORING AND REPORTING PLAN DUE DATES	40
TABLE 12. COSTS OF RETROFITTING THE CATCH BASIN INSERTS. (DOLLARS IN THOUSANDS)	42
TABLE 13. COSTS ASSOCIATED WITH VSS	43
TABLE 14. COSTS ASSOCIATED WITH LOW CAPACITY VORTEX GROSS POLLUTANT SEPARATION SYSTEMS.	
(DOLLARS IN THOUSANDS)	43
TABLE 15. COSTS ASSOCIATED WITH LARGE CAPACITY VORTEX GROSS POLLUTANT SEPARATION SYSTEMS.	
(DOLLARS IN THOUSAND)	
TABLE 16. SAMPLE COSTS FOR END OF PIPE NETS	44
TABLE 17. COST COMPARISON (AMOUNTS IN MILLIONS)	46

I. Introduction

The California Regional Water Quality Control Board, Los Angeles Region (Regional Board) has developed this total maximum daily load (TMDL) to attain the water quality standards for trash in Machado Lake in the Dominguez Channel Watershed. The TMDL has been prepared pursuant to state and federal requirements to preserve and enhance water quality for impaired waterbodies within Coastal Watersheds of Los Angeles and Ventura Counties.

The California Water Quality Control Plan, Los Angeles Region (Basin Plan) sets standards for surface waters and ground waters in the Coastal Watersheds of Los Angeles and Ventura Counties. These standards are comprised of designated beneficial uses for surface and ground water, numeric and narrative objectives necessary to support beneficial uses, and the state's antidegradation policy. Such standards are mandated for all waterbodies within the state under the Porter-Cologne Water Quality Act. In addition, the Basin Plan describes implementation programs to protect all waters in the region. The Basin Plan implements the Porter-Cologne Water Quality Act (also known as the "California Water Code") and serves as the State Water Quality Control Plan applicable to the lake mentioned above, as required pursuant to the federal Clean Water Act (CWA).

Section 305(b) of the CWA mandates biennial assessment of the nation's water resources, and these water quality assessments are used to identify and list impaired waters. The resulting list is referred to as the 303(d) list. The CWA also requires states to establish a priority ranking for impaired waters and to develop and implement TMDLs. A TMDL specifies the maximum amount of a pollutant that a waterbody can receive and still meet water quality standards, and allocates pollutant loadings to point and non-point sources.

The United States Environmental Protection Agency (USEPA) has oversight authority for the 303(d) program and must approve or disapprove the state's 303(d) lists and each specific TMDL. USEPA is ultimately responsible for issuing a TMDL, if the state fails to do so in a timely manner.

As part of California's 1996, 1998, and 2002 303(d) list submittals, the Regional Board identified Machado Lake in the Dominguez Channel Watershed as being impaired due to trash.

A consent decree between the USEPA, the Santa Monica BayKeeper and Heal the Bay Inc., represented by the Natural Resources Defense Council (NRDC), was signed on March 22, 1999. This consent decree requires that all TMDLs for the Los Angeles Region be adopted within 13 years. The consent decree also prescribed schedules for certain TMDLs. This TMDL for Machado Lake (Harbor Lake) fulfills Analytical Unit No. 81 of the Consent Decree.

This TMDL staff report and accompanying Basin Plan Amendment incorporate the numeric targets, Baseline Waste Load Allocations for point sources and Baseline Load Allocations for nonpoint sources, margin of safety and implementation and compliance schedules.

The Trash TMDLs for Machado Lake will be implemented by Basin Plan Amendments and are therefore subject to Public Resources Code Section 21083.9 that requires California Environmental Quality Act (CEQA) Scoping and Analysis to be conducted for Regional Projects. CEQA Scoping involves identifying a range of project/program related actions, alternatives, mitigation measures, and significant effects to be analyzed in an EIR or its Substitute Environmental Documents (SEDs). On December 6, 2006 a CEQA Scoping meeting was held to present and discuss the foreseeable potential environmental impacts of compliance with the Trash TMDL at the Los Angeles Regional Water Quality Control Board for Machado Lake in the Dominguez Channel Watershed. Notices of the CEQA Scoping hearing were posted in the Los Angeles Times on November 3, 2006 and on Regional Board's website. Electronic mails were also sent to interested jurisdictions including cities and/or counties with jurisdiction in or bordering the watersheds of concerns. Input from all stakeholders and interested parties was solicited for consideration in the development of the CEQA document.

This Trash TMDL is based on existing, readily available information concerning the conditions in the CWA 303(d) listed watershed in Southern California, as well as TMDLs previously developed by the State and USEPA.

II. Problem Statement

The problem statement consists of descriptions of the watershed, climate, beneficial uses, water quality objectives, and impairments caused by trash to Machado Lake.

A. Description of the Dominguez Channel Watershed

Machado Lake is located within the Dominguez Channel watershed bordered by Rosecrans and Dominguez Hills with an elevation of 200 feet at the north and east, by Palos Verdes Hills with an elevation of 1,480 feet at the southwest, and by Port of Los Angeles and Port of Long Beach to the south. The lake, formerly known as Harbor Park Lake in Ken Malloy Harbor Regional Park (KMHRP) overseen by Los Angeles City Department of Recreation and Parks, was original used for flood control serving Wilmington and Harbor City areas, and for boating and fishing. KMHRP is west of the Harbor Freeway and East of Vermont Avenue between Tosco Refinery on the south and Pacific Coast Highway on the north.

The 40 acre, averagely 3 feet deep kidney shape Machado Lake runs approximately 3,000 feet north-southerly embracing Harbor Park Municipal Golf course and Los Angeles Harbor College to the east. A marsh area at the north end of the lake that has shallow water less than 1 foot deep or may be dry during summer consists of a large amount of cattails and reed plants. Trails on mostly grassy lawns, a boat house, gardens, parking lots, and where the majority of activities occur, are at the west of the lake. A concrete dam at the south end of Machado Lake separates the lake from a lower wetland which is about 63.5 acres and one of the last wetlands in the Los Angeles. The depth of the lake near the dam is roughly 10 feet. Overall the lake surface is at 10 feet above MSL.

Machado Lake is a receiving body of urban and storm water runoff from storm drain system covering an approximately 20 square mile watershed. Wilmington Drain collects runoff July 11, 2007

5 Machado Lake Trash TMDL

from the surrounding cities of Lomita, Torrance, Carson, and Los Angeles, and then discharges over 50 percent of the water into Machado Lake at northeast corner. The rest of the water enters the lake through other storm drains including Project No. 77 channel, Harbor City Relief Drain located at the west end of the lake, City of Los Angeles drains for runoff from streets and Harbor Park Municipal Golf Course. Wilmington Drain, Project 77 and Harbor City Relief Drain collect storm water from communities of Harbor City, Lomita, Carson, Torrance and Wilmington, and from Walteria Lake drainage area. In addition, two Project 643 outlets discharge to the wetland area. During the dry season, Machado Lake is replenished via a City of Los Angeles Department of Water And Power (LADWP) potable water pipeline and dry weather runoff.

Water from the lake overflows the dam to the wetland area prior to flowing out to the ocean through the Harbor Outflow located at the southeast corner or the park. The harbor Outflow structure is connected to the West Basin of Los Angeles Harbor.

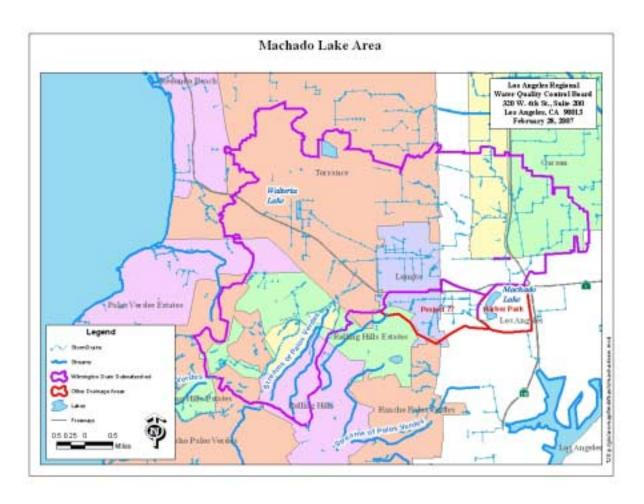


Figure 1. Machado Lake and Wilmington Drain Subwatershed

B. Climate

The climate in the Dominguez Channel Watershed is typical southern California weather. Summers are relatively warm and dry and winters are mildly wet. Averagely seven inches of rainfall occurs in the peak months of the winter (LACDPW, 2006). Storm events and the resulting high stream flows are highly seasonal, grouped heavily in the months of October through March, with an occasional major storm as early as September and as late as April. Rainfall is rare in other months, and major storm flows historically have not been observed outside of the wet-weather season.

1-Year 30-Min Rainfall Intensity (Inches/Hour)

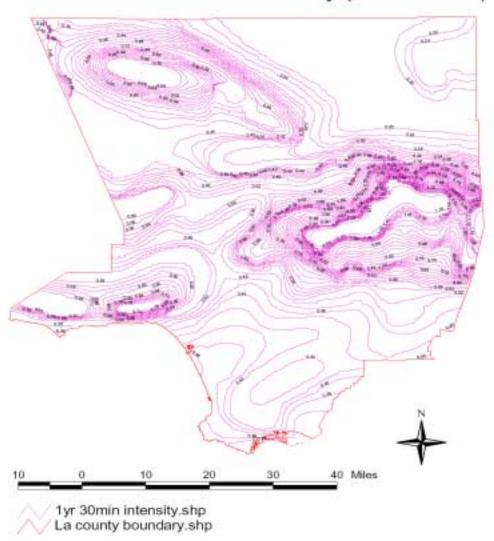


Figure 2. Isohyetal Map of Rainfall Intensities in Portions of Los Angeles County Prepared by Los Angeles County Department of Public Works, 2003.

* The isohyethal map may be updated by the Los Angeles County hydrologist to reflect additional rain data. Data published by the Los Angeles County Department of Public Works are prospectively incorporated by reference into this TMDL and accompanying Basin Plan amendment.

C. Beneficial Uses of Machado Lake

The various uses of waters in the Los Angeles Region, referred as beneficial uses, are designated in the Basin Plan. These beneficial uses are the cornerstone of the State and Los Angeles Water Board's effort to protect water quality, as water quality objectives are set at levels that will protect the most sensitive beneficial use of a waterbody. Brief descriptions of the beneficial uses most likely to be impaired due to trash in the watersheds or waterbodies of concern are provided in this section.

The *Basin Plan* for the Los Angeles Regional Board (1994) defines 7 types of beneficial uses for Machado Lake in the City of Los Angeles, which are rated as existing (E) or potential (P) as shown in Table 1.

Surface Waters	Hydro. Unit#	MUN	REC1	REC2	WARM	WILD	RARE	WET
Machado Lake	405.12	P*	Е	Е	Е	Е	Е	Е
E = Existing beneficial use								
P = Potential beneficial use								
* = MUN c	* = MUN designation under SB 88-63 and RB 89-03. Some may be exempt.							

Table 1. Beneficial Uses of Machado Lake

Machado Lake has a potential beneficial use of Municipal and Domestic Supply (MUN), and six existing beneficial uses including Water Contact Recreation (REC-1), Non-contact Water Recreation (REC-2), Warm Freshwater Habitat (WARM), Wildlife Habitat (WILD), Rare, Threatened, or Endangered Species (RARE), and Wetland Habitat (WET). The designated beneficial uses for Machado Lake are briefly described below. All beneficial uses must be protected.

Machado Lake (40 acres) and associated wetlands (64 acres) serve as flood retention basins for approximately 20 square miles of the Dominguez Watershed. Discharges from the lake and wetlands enter the West Basin of the Los Angeles Harbor through the Harbor Outflow structure.

The Machado Lake ecosystem supports both terrestrial and aquatic wildlife. In general, native species dominate the terrestrial wildlife community, while non-native species dominate the aquatic community. The riparian woodland, seasonal wetland, and scrub upland that surrounds the lake supports hundreds of bird species, including sensitive, threatened and endangered species, such as the brown pelican, California least tern, western least bittern, American peregrine falcon, coastal California gnatcatcher, western snowy plover, white-tailed kite, yellow warbler, and tri-colored blackbird.

Fish species currently found in the lake are primarily introduced, non-native species, including, large mouth bass, bluegill, green sunfish, channel catfish, black bullhead, carp, goldfish, and mosquito fish. Not much is known about amphibians and reptiles found in this

ecosystem; however western toad, Pacific tree frog, leopard frog, and bullfrog have been documented in the park.

D. Water Quality Objectives

Water quality standards consist of a combination of beneficial uses, water quality objectives and the State's Antidegradation Policy. Regional Board staff finds that the narrative water quality objectives applicable to this TMDL are floating materials: "Waters shall not contain floating materials, including solids, liquids, foams, and scum, in concentrations that cause nuisance or adversely affect beneficial uses" and solid, suspended, or settleable materials: "Waters shall not contain suspended or settleable material in concentrations that cause nuisance or adversely affect beneficial uses." The State's Antidegradation Policy is formally referred to as the Statement of Policy with Respect to Maintaining High Quality Waters in California (State Board Resolution No. 68-16).

E. Impairment of Beneficial Uses

Existing beneficial uses impaired by trash in Machado Lake are Water Contact Recreation (REC-1), Non-contact Water Recreation (REC-2), Warm Freshwater Habitat (WARM), Wildlife Habitat (WILD), Rare, Threatened, or Endangered Species (RARE), and Wetland Habitat (WET). These beneficial uses in Machado Lake are impaired by accumulations of suspended and settled debris. Common items that have been observed by Regional Board staff include styrofoam cups, styrofoam food containers, glass and plastic bottles, paper cartons, packaging materials, plastic bags, and cans. Heavier debris can be transported during storms as well.

Trash in waterways causes significant water quality problems. Small and large floatables can inhibit the growth of aquatic vegetation, decreasing spawning areas and habitats for fish and other living organisms. Wildlife living in lakes and in riparian areas can be harmed by ingesting or becoming entangled in floating trash. Except for large items, settleables are not always obvious to the eye. They include glass, cigarette butts, rubber, construction debris and more. Settleables can be a problem for bottom feeders and can contribute to sediment contamination. Some debris (e.g. diapers, medical and household waste, and chemicals) are a source of bacteria and toxic substances. Floating debris that is not trapped and removed will eventually end up on the beaches or in the open ocean, repelling visitors away from our beaches and degrading coastal waters.

For aquatic life, buoyant (floatable) elements tend to be more harmful than settleable elements, due to their ability to be transported throughout the waterbody and ultimately to the marine environment. Persistent elements such as plastics, synthetic rubber and synthetic cloth tend to be more harmful than degradable elements such as paper or organic waste. Glass and metal are less persistent, even though they are not biodegradable, because wave action and rusting can cause them to break into smaller pieces that are less sharp and harmful. Natural rubber and cloth can degrade but not as quickly as paper (U.S. EPA, 2002). Smaller elements such as plastic resin pellets (a by-product of plastic manufacturing) and cigarette butts are often more harmful to aquatic life than larger elements, since they can be ingested by a large number

of small organisms which can then suffer malnutrition or internal injuries. Larger plastic elements such as plastic grocery bags are also harmful to larger aquatic life such as sea turtles, which can mistake the trash for floating prey and ingest it, leading to starvation or suffocation.

Trash in waterbodies can threaten the health of people who use them for wading or swimming. Of particular concern are the bacteria and viruses associated with diapers, medical waste (e.g., used hypodermic needles and pipettes), and human or pet waste. Additionally, broken glass or sharp metal fragments in streams can cause puncture or laceration injuries. Such injuries can then expose a person's bloodstream to microbes in the stream's water that may cause illness. Also, some trash items such as containers or tires can pond water and support mosquito production and associated risks of diseases such as encephalitis and the West Nile virus.

Leaf litter is considered trash when there is evidence of intentional dumping. Leaves and pine needles in streams provide a natural source of food for organisms, but excessive levels due to human influence can cause nutrient imbalance and oxygen depletion in streams, to the detriment of the aquatic ecosystem. Clumps of leaf litter and yard waste from trash bags should be treated as trash in the water quality assessment, and not confused with natural inputs of leaves to streams. If there is a question in the field, check the type of leaf to confirm that it comes from a nearby riparian tree. In some instances, leaf litter may be trash if it originates from dense ornamental stands of nearby human planted trees that are overloading the stream's assimilative capacity for leaf inputs. Other biodegradable trash, such as food waste, also exerts a demand on dissolved oxygen, but aquatic life is unlikely to be adversely affected unless the dumping of food waste is substantial and persistent at a given location.

Wildlife impacts due to trash occur in creeks, lakes, estuaries, and ultimately the ocean. The two primary problems that trash poses to wildlife are entanglement and ingestion, with entanglement the more common documented effect (Laist and Liffmann, 2000). Marine mammals, turtles, birds, fish, and crustaceans all have been affected by entanglement in or ingestion of floatable debris. Many of the species most vulnerable to the problems of floatable debris are endangered or threatened by extinction.

Entanglement results when an animal becomes encircled or ensnared by debris. It can occur accidentally, or when the animal is attracted to the debris as part of its normal behavior or out of curiosity. Entanglement is harmful to wildlife for several reasons. Not only can it cause wounds that can lead to infections or loss of limbs; it can also cause strangulation or suffocation. In addition, entanglement can impair an animal's ability to swim, which can result in drowning, or in difficulty in moving, finding food, or escaping predators (U.S. EPA, 2001).

Ingestion occurs when an animal swallows floatable debris. It sometimes occurs accidentally, but usually animals feed on debris because it looks like food (e.g., plastic bags look like jellyfish, a prey item of sea turtles). Ingestion can lead to starvation or malnutrition if the ingested items block the intestinal tract and prevent digestion, or accumulate in the digestive tract, making the animal feel "full" and lessening its desire to feed. Ingestion of sharp objects can damage the mouth, digestive tract and/or stomach lining and cause infection or pain. Ingested items can also block air passages and prevent breathing, thereby causing death (U.S. EPA, 2001).

Common settled debris includes glass, cigarettes, rubber, construction debris and more. Settleables are a problem for bottom feeders and dwellers and can contribute to sediment contamination. Larger settleable items such as automobiles, shopping carts, and furniture can redirect stream flow and destabilize the channel.

In conclusion, trash in waterbodies can adversely affect humans, fish, and wildlife. Not all water quality effects of trash are equal in severity or duration. The water quality effects of trash depend on individual items and their buoyancy, degradability, size, potential health hazard, and potential hazards to fish and wildlife.

The prevention and removal of trash in Machado Lake will ultimately lead to improved water quality and protection of aquatic life and habitat, expansion of opportunities for public recreational access, enhancement of public interest in the lake and public participation in restoration activities, and propagation of the vision of the watershed as a whole and enhancement of the quality of life of riparian residents.

F. Trash Impairments of Machado Lake

Trash impairment of Machado Lake was confirmed by the inspection on September 21, 2006 by the Regional Board staff. During the boat tour which started at approximately 9:00AM, staff found trash including styrofoam cups, paper plates, convenient food containers, and plastic beverage bottles drifting at several locations on the lake. The trash accumulated near the boat house, along the shore, and by a fence where water overflows to the wetland area at the south end of the lake.

Most grass areas between parking lots and Machado Lake did not have too much trash due to the availability of trash cans along hiking/walking trails, except that next to the office of day labors in the parking lot at the northwest end of the lake. The most commonly found trash in this area was cigarette buds and boxes, plastic beverage bottles, Styrofoam food or beverage containers. Similar types of trash were also observed near picnic tables. Other more unusual items discovered here are some mechanic oil containers.

According to staff of Los Angeles City, Department of Recreation and Parks, there are large transient populations at the northeast portion of the Ken Malloy Harbor Regional Park between Pacific Coast Highway (PCH) and Machado Lake. On the entrance to the suspected camp ground of the transient populations, substantial amount of trash, mostly newspapers, plastic bags, garments, plastic or Styrofoam beverage or food containers, etc., were randomly discarded everywhere. This entrance is on the discharge pathway of Wilmington Drains coming from the north side of PCH. The stormwater discharged into the Wilmington Drain will flood this area and carry trash to Machado Lake during wet seasons.

It was almost dry at where Wilmington Drain enters Ken Malloy Harbor Regional Park (KMHRP). Water level was also low but not dry at the Wilmington Drain. There was a boom system across the entire Wilmington Drain. The yellow boom system is a floating devise with nets underneath. It serves as a barricade to prevent floating objects from flowing further

11

downstream. Minor trash was observed in the Wilmington Drain. But large settleable items such as shopping cart and parts were found at the nearly dry bottom of the drain.



Figure 3. Photo of Machado Lake near boat house.

Although metal screens were placed at the outlets of project 77 and Harbor City storm drains at the west side of Machado Lake, aluminum cans, cigarettes butts and boxes, Styrofoam beverage and food containers and plastic bottles were discovered on the lake and scattered along the paths between outlets and the lake.

III.Numeric Target

The numeric target is derived from the narrative water quality objective in the Basin Plan for floating material:

"Waters shall not contain floating materials, including solids, liquids, foams, and scum, in concentrations that cause nuisance or adversely affect beneficial uses";

and for solid, suspended, or settleable materials:

"Waters shall not contain suspended or settleable material in concentrations that cause nuisance or adversely affect beneficial uses."

The numeric target for this TMDL is zero trash in Machado Lake and on the shoreline. Zero is defined as no trash immediately following each collection and assessment consistent with an established minimum frequency. The minimum frequency is established at an interval that prevents trash from accumulating in deleterious amounts in between collections. Regional Board staff has not found information to justify any value other than zero that would fully support the designated beneficial uses. Further, court rulings have found that a numeric target of zero trash is legally valid. The numeric target was used to calculate the Load Allocations for nonpoint sources and Waste Load Allocations for point sources, as described in the following sections of this Staff Report.

IV. Source Analysis

The major source of trash in the lake results from litter, which is intentionally or accidentally discarded in watershed drainage areas and in the vicinity of Machado Lake. These potential sources can be categorized as point sources and nonpoint sources depending on the transport mechanisms which include:

- 1. Storm drains: trash that is deposited throughout the watershed is carried to the various sections of the lake during and after rainstorms through storm drains. This is a point source.
 - 2. Wind action: trash can also blow into the lake directly. This is a nonpoint source.
 - 3. Direct disposal: direct dumping or litter into the lake. This is a nonpoint source.

Although the land use area around the vicinity of Machado Lake is mainly high density residential, the major contributor of trash to the lake is nonpoint sources due to the open space and park.

A. Point Sources

Trash conveyed by storm water through storm drains to Machado Lake is evidenced by trash accumulation at the base of storm drains discharging to the lake and catch basins which collect runoff from surrounding lands.

Based on reports and research on other watersheds, the amount and type of trash washed into the storm drain system appears to be a function of the surrounding land use. The City of Long Beach has recorded trash quantity collected at the mouth of the Los Angeles River; the result suggested that the total trash amount is somewhat linearly correlated with the precipitation (see the table below). A similar conclusion was also found that the amount of gross pollutants entering the stormwater system is rainfall dependent but does not necessarily depend on the source (Walker and Wong, December 1999). The amount of trash which enters the stormwater system depends on the energy available to re-mobilize and transport deposited gross pollutants on street surfaces rather than on the amount of available gross pollutants deposited on street surfaces. Where gross pollutants exist, a clear relationship between the gross pollutant load in the stormwater system and the magnitude of the storm event has been established. The limiting mechanism affecting the transport of gross pollutants, in the majority of cases, appears to be re-mobilization and transport processes (i.e., stormwater rates and velocities).

Year	Trash (Tons)	Precipitation (inches)
95-96	4162	12.44
96-97	3993	12.4
97-98	9290	31.01

98-99	3091	9.09
99-00	3844	11.57
00-01	4437	17.94
01-02	1858	4.42
02-03	4630	16.42
03-04	2636	9.25
04-05	12225	37.25
05-06	1059	13.19

Table 2. Storm Debris Collection Summary for Long Beach: Debris is measured in Tonnage. (Signal Hill 2006)

To estimate trash generation rates, research from other watersheds was analyzed by Regional Board staff. The most relevant watershed to the watersheds surrounding Machado Lake was done by Los Angeles County Department of Public Works. Under the conditional approval by Executive Officer of Los Angeles Regional Board, Los Angeles County implemented Los Angeles Litter Monitoring Plan incorporating trash quantity analysis from land uses of high density residential, low density residential, commercial, industrial and open space/park in the watersheds of Los Angeles River and Ballona Creek. The plan consisted of installing a minimum of 500 catch basin insert with a minimum of 10 sites per land use. The plan also included the installation of 5 continuous Deflective Separator (CDS) units in the two watershed. One CDS unit was placed in each land use with all of the upstream catch basins fitted with insert. This data will be also be referenced at the consideration of Baseline Load Allocation.

B. Nonpoint Sources

Nonpoint source pollution is commonly caused by a wide range of activities including urban development, agriculture, and recreation, and is identified as a parallel attribute to the trash problem at the Machado Lake. The location of these waterbodies immediately adjacent to residential properties allows access to the lake and shores and supports recreational activities such as picnicking and fishing. The trash deposited in the lake resulting from nonpoint sources is functions of transport mechanisms including wind and stormwater.

There are limited studies particularly to define the relationship between the strength of winds and movement of trash from land surface to a waterbody. Lighter trash with sufficient surface area to sail with wind, such as plastic bags, beverage containers, paper or plastic convenient food containers are easily lifted, and carried to waterbodies. Also, as described in the point source section, stormwater carries trash from lakeshores to waterbodies. Transportation of pollutants from one location to another is determined by the energy of both wind and stormwater.

In consideration of transport mechanisms, existing trash in the environment nearby a lake is the fundamental cause of nonpoint sources trash loading. Based on observation, land use can be generally be divided into categories of high density residential and open space/parks areas. Residents may accidentally discard trash to the backyard, grass or trails in the parks, or roads which initiate the journey of trash to waterbodies via wind or stormwater. Different use of

the open space/park may be responsible for different degrees of trash impairment. For example, areas with picnic tables closer to the lake have a higher likelihood to have more trash on the ground near the lake than in parking lots. Visitation rates also appear to be correlated to the amount of trash from nonpoint source.

Most of the nonpoint source trash along lakeshores eligible to travel with wind or stormwater is the result of human activities. Records of cleanup days at Lake Erie in 2006 indicate that the top items found were cigarette butts, beverage containers, food wrappers/containers, caps and lids, and eating utensils (Pennsylvania, 2006). The findings are consistent with the item found around Machado Lake during site inspections.

V. Linkage Analysis

This TMDL is based on numeric targets derived from narrative water quality objectives for floating materials and solid, suspended, or settleable materials. The narrative objectives prescribe that waters shall not contain these materials in concentrations that cause nuisance or adversely affect beneficial uses. Based on these targets, staff finds the capacity of Machado Lake to accumulate trash is zero.

VI. Waste Load and Load Allocations

Both point sources and nonpoint sources are identified as sources of trash in Machado Lake. For point sources, the strategy for attaining water quality standards focuses on assigning Waste Load Allocations (WLAs) to the Permittees and Co-Permittees of the Los Angeles County Municipal Separate Storm Sewer System (MS4) Permit (hereinafter referred to as Permittees). The WLAs will be implemented through permit requirements. For nonpoint sources, the strategy for attaining water quality standards focuses on assigning Load Allocations (LAs) to land owners and agencies in the vicinity of Machado Lake. Final WLAs and LAs are zero trash. The LAs will be implemented through regulatory mechanisms that implement the State Board's 2004 Nonpoint Source Policy such as conditional waivers, waste discharge requirements, or prohibitions.

WLAs and LAs are based on a phased reduction from the Baseline Waste Load and Load Allocations, estimated as the current discharge, over an eight-year period for full-capture compliance option, and a five-year period for MFAC compliance option, as discussed below. WLA assignees may comply with WLAs through implementation of full capture systems or implementation of partial capture systems and nonstructural BMPs. LA assignees may comply with LAs through implementation of nonstructural BMPs or a program of minimum frequency of trash assessment and collection.

The Baseline Load Allocations for nonpoint source responsible jurisdictions are based on data from recent trash generation studies from the City of Calabasas. The Baseline Waste Load Allocations for responsible jurisdictions are based on studies conducted as part of the LA River Trash TMDL. The Baseline WLAs for California Department of Transportation (Caltrans) are based on their Litter Management Pilot Study. The Regional Board may revise

the Baseline WLAs and LAs based on studies provided by responsible jurisdictions within the first two years of the TMDL implementation period.

A. Waste Load Allocations

Waste Load Allocations for point sources are assigned to the responsible jurisdictions. WLAs may be issued to additional responsible jurisdictions in the future under Phase II of the US EPA Stormwater Permitting Program, or other applicable regulatory programs. The Baseline Waste Load Allocation is calculated based on data collected by Los Angeles County Department of Public Works during the 2002/03 and 2003/04 storm years for Los Angeles River and Ballona Creek Watersheds. Responsible jurisdictions may also use data collected during the first two years of implementation of their Trash Monitoring and Reporting Plan (TMRP) to derive a trash generation rate, and if approved by the Regional Board's Executive Officer, a waste load allocation.

The TMRP will derive a representative trash generation rate for various land uses from responsible permittees discharging stormwater to the waterbodies. This TMRP shall include, but is not limited to, assessment and quantification of trash collected from the surfaces and shoreline of Machado Lake or from responsible jurisdiction land areas. The monitoring plan shall provide details of the frequency, location, and reporting of trash monitoring. Responsible jurisdictions shall propose a metric (e.g., weight, volume, pieces of trash) to measure the amount of trash in Machado Lake and on the land area surrounding the lake. The derived trash generation rate may be used to define an appropriate Waste Load Allocation, which will be implemented upon approval by the Executive Officer.

Los Angeles County, under the conditional approval by Executive Officer of Los Angeles Regional Board, implemented Los Angeles Litter Monitoring Plan incorporating trash quantity analysis from land uses of high density residential, low density residential, commercial, industrial and open space/park.

If Responsible Jurisdictions use the data from Los Angeles County, the Baseline Waste Load Allocation for the responsible jurisdictions is equal to 5334 gallons of uncompressed trash per square mile per year. Trash collected from catch basins or CDS units, excluding sediment and vegetation from man-made trash, was weighed after "drip dry" process. The Baseline Waste Load Allocation is calculated by averaging total trash amount measured in 2-year period divided by all drainage areas for all land uses. However, no differentiation is applied for different land uses in the Baseline Waste Load Allocation.

One of the goals of the Trash Monitoring and Reporting Plan is to derive a representative trash generation rate for various land uses from responsible jurisdictions discharging stormwater to the waterbodies. The Baseline Waste Load Allocation for any single responsible jurisdiction is the sum of the products of each land use area multiplied by the Waste Load Allocation for the land use area, as shown below:

 $WLA = \sum for\ each\ city (area\ by\ land\ uses \bullet allocations\ for\ this\ land\ use)$

Southern California Association of Governments (SCAG) classified twelve types of land uses for every city and unincorporated area in the watershed. The land use categories are: (1) high density residential, (2) low density residential, (3) commercial and services, (4) industrial, (5) public facilities, (6) educational institutions, (7) military installations, (8) transportation, (9) mixed urban, (10) open space and recreation, (11) agriculture, and (12) water. Given that the minimum mapping resolution is 2.5 acres, a non-critical land use unit may not be mapped if it is less than 2.5 acres in size. The details of land use categories are provided in the Appendix I.

Data collected during Trash Monitoring and Reporting Plan will be used to establish specific trash generation rates per land use. The land use categories that are used by the Los Angeles County Department of Public Works relevant to Machado Lake are:

- High density residential,
- Low density residential,
- Commercial.
- Industrial,
- Public Facilities,
- Education,
- Military,
- Transportation,
- Mixed Urban,
- Open space and parks,
- Agriculture,
- Water.

Transportation land use under Caltrans' jurisdiction will be covered under Caltrans' permit. Caltrans will be required to submit a monitoring plan for that land use, and will be assigned a Waste Load Allocation. Major boulevards that are currently under Caltrans' jurisdiction, but are affected by trash generated on municipal sites will be addressed by the cities concerned.

Land uses for Public facilities, Educational Institutions, Mixed urban, Agriculture, and Water were exempt from monitoring based on the assumption made by Los Angeles County that the public facilities and mixed urban land uses have the same litter generation rate. It also applies to transportation and industrial land uses, and agricultural and open space land uses.

Responsible jurisdictions may provide acreage of above mentioned land uses within their jurisdiction in order to revise their contributions from their assigned Baseline Waste Load Allocations. The Baseline Waste Load Allocations for responsible jurisdictions are presented in Table 5. The values shown are uncompressed volumes in gallons. A more detailed breakdown along land uses is provided in Appendix II and III. The appendices contain tables which show the square mileage for each land use for each responsible jurisdiction in watershed, and a list of maps showing land uses for each permittee. For permittees that are only partially located in the watershed, the square mileage indicated is for the portion in the watershed only.

The appendix contains a table which shows the square mileage for each land use for responsible jurisdiction in the target section of the watershed, and a list of maps showing land uses for each permittee. For responsible jurisdictions that are only partially located on the

watershed, the square mileage indicated is for the part of this permittee that is in the watershed only.

Baseline Waste Load Allocations for Caltrans Stormwater Permit

Under the Los Angeles River TMDL, a Litter Management Pilot Study (LMPS) was conducted to evaluate the effectiveness of several litter management practices in reducing litter that is discharged from Caltrans storm water conveyance systems. The LMPS employed four field study sites, each of which was used to test a separate BMP. Each site included three replicate testing pairs, consisting of one site designed to measure the amount of trash produced when treatment was applied, and one control with no treatment site. The LMPS averaged the data collected at the control outfalls in order to obtain the annual litter loads. The average combined total loads for the three control outfalls at each site normalized by the total area of control catchments is presented in the following table, adapted from the LMPS report:

Site	Weight lbs/sq mi	Volume cu ft/sq mi
1E	10584.00	1312.97
1W	7479.36	971.73
6	7479.36	881.34
8	4374.72	404.51

Table 3. Average Combined Total Loads for Control Outfalls at 3 Litter Management Pilot Study (LMPS) Sites.

The Baseline Waste Load Allocation for weight and volume load generation for freeways is arrived at by averaging weight and volume columns. (see Table 4.) It is to be noted that control site 1E already had one BMP in place before testing of the other BMPs, as it was cleaned monthly through an "Adopt a Highway" program.

Weight lbs/sq mi	Volume cu ft/sq mi
7479.36	892.64

Table 4 A Preliminary Baseline Waste Load Allocation for Weight and Volume for Freeways.

Responsible Jurisdiction	Point Source Area (Mile ²)	Baseline WLA (gals/year)
Carson	1.53	8141.47
Lomita	1.76	9392.99
City of Los Angeles	2.31	12331.17
Los Angeles County	1.56	8304.02
Los Angeles County Flood		
Control District	0.03	16.41
Palos Verdes Estates	0.37	1976.33
Rancho Palos Verdes	0.98	5226.71
Redondo Beach	0.00	18.16
Rolling Hills	0.56	3001.09
Rolling Hills Estates	1.22	6498.83
Torrance	6.53	34808.97
Caltrans	0.63	4215.84

Table 5. Machado Lake Trash TMDL Baseline Waste Load Allocations, assuming a trash generation rate of 5334 (gallons of uncompressed litter)

Table 5 shows the Baseline WLAs for all point sources, in gallons per year, assuming a trash generation rate of 5334 gallons of uncompressed trash per square mile per year. If the MS4 Permittees use their TMRPs to derive site specific trash generation rates, the Baseline WLAs will be calculated by multiplying the point source areas by the derived trash generation rates.

B. Load Allocations

Load Allocations (LAs) for nonpoint sources are assigned to the responsible jurisdictions. LAs may be issued to additional responsible jurisdictions in the future under Phase II of the US EPA Stormwater Permitting Program, or other applicable regulatory programs. Load Allocations for nonpoint sources also follow phased reduction from Baseline Load Allocations. According to the Porter-Cologne Act, Load Allocations may be addressed by conditional Waivers of WDRs.

Responsible jurisdictions shall monitor the trash quantity deposited in the vicinities of Machado Lake as well as on the lake to comply with the Baseline Load Allocation. Data collected through the Trash Monitoring and Reporting Plan may define the percentage of trash migrating from land to waterbodies.

The area adjacent to the waterbody, or defined as nonpoint source, is the composition of multiple land uses. There are parking lots, recreational area, picnic area, hiking area under the jurisdiction of the City of Los Angeles. The county's unincorporated land includes residential area, commercial area, public services, roads, and open space/park area. Each sub-area described above may contribute at different levels of trash to the lake. By applying the similar concept that was applied for the Waste Load Allocation, the Load Allocation for any designated nonpoint source area is the sum of the products of each land use subarea multiplied by the Load Allocation for the land use subarea, as shown below:

$$LA = \sum for\ each\ Nonpoint\ source (subarea\ by\ land\ uses \bullet\ allocations\ for\ this\ land\ use)$$

The boundary of point sources for Machado Lake is defined by extent of storm drains discharging to the waterbodies of concern, which includes drainage areas of Wilmington Drains and Project 77. Nonpoint source areas are where trash may be carried over ground by stormwater, wind or park users to waterbodies. Generally, the entire Ken Malloy Regional Harbor Park is considered as the nonpoint source area. Figure 4, below, illustrates the subwatershed used to calculate Baseline Waste Load and Load Allocations by each land use's surface.

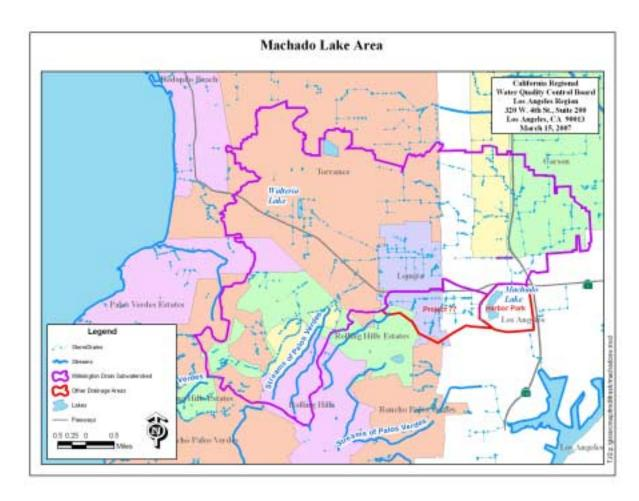


Figure 4. Areas used to determine Baseline Waste Load and Load Allocations for point and nonpoint sources trash at Machado Lake.

Based on a study by the City of Calabasas, the trash generation rate from nonpoint sources areas, including agricultural areas, open space and parks areas, is 640 gallons per square mile per year. Responsible jurisdictions may implement their TMRPs to obtain site specific trash generation rates for the first two years of the implementation period, and, if approved by the Regional Board's Executive Officer, ultimately define the trash Baseline Load Allocations. Responsible jurisdictions shall develop a plan for nonpoint source trash monitoring in the TMRP, which needs to be approved by the Executive Officer of the Regional Board. The data collected shall include, but is not limited to, the details of the frequency, location, and reporting of trash monitoring, as well as a metric (e.g., weight, volume, pieces of trash) to measure the amount of trash in Machado Lake and on the land area surrounding the lake. Data collected shall include the trash in Machado Lake, and trash accumulated in the responsible jurisdiction land areas which could possibly be carried directly to the surface water by stormwater, wind, or human activities. Analyzing data may define the relationship between the trash quantities in the water to that on the surrounding environment. The derived trash generation rate may be used to define an appropriate Load Allocation, which will be implemented upon approval by the Executive Officer of the Regional Board.

Assuming that trash within a reasonable distance from the waterbodies of concern has high potentiality to be in the waterbodies and excluding the areas addressed by NPDES or any

other existing permits for point sources, the nonpoint source surface areas along the waterbody perimeter are calculated and separated by the following categories:

- Parks including picnic areas and trail
- Parking lots

Table 6 summarizes the area and the tentative Baseline Load Allocations for responsible jurisdictions, assuming a trash generation rate of 640 gallons of uncompressed trash per square mile per year. If data collected from the Trash Monitoring and Reporting Plan is used to define a site specific trash generation rate, the Baseline Load Allocation will be calculated by multiplying the nonpoint source area by the trash generation rate.

Responsible Jurisdictions	Nonpoint Source Area (Mile ²)	Baseline LA (Gals/year)
City of Los Angeles	0.68	435.20

Table 6. Machado Lake Trash TMDL Baseline Load Allocations, assuming a trash generation rate of 640 (gallons of uncompressed litter)

VII. Margin of Safety

A margin of safety (MOS) accounts for uncertainties in the TMDL analysis. The MOS can be expressed as an explicit mass load that is not allocated to responsible jurisdictions, or included implicitly in the WLAs and LAs that are allocated. Because this TMDL sets WLAs and LAs as zero trash, staff finds the TMDL includes an implicit MOS and that an explicit MOS is not necessary for this TMDL.

VIII. Critical Conditions

Critical conditions for the Machado Lake are based on three conditions that correlate with loading conditions:

- Major Storm (as proposed by responsible jurisdictions in the Trash Monitoring and Reporting Plan and approved by the Executive Officer);
- Wind advisories issued by the National Weather Service;
- High visitation On weekends and holidays from May 15 to October 15.

IX. TMDL Implementation and Compliance

This section describes TMDL implementation programs for compliance with the TMDL. Compliance with the TMDL is based on the Numeric Target and the Waste Load and Load Allocations which are defined as zero trash in and on the shorelines of Machado Lake. Consequently, compliance is based on implementing a program for trash assessment and collection, or alternatively for point source dischargers, full capture devices, to attain a progressive reduction in the amount of trash in Machado Lake. Dischargers who do not implement full capture devices shall propose a program for a Minimum Frequency of Assessment and Collection (MFAC). The MFAC program is required to attain a progressive reduction in the amount of trash collected from the lake surface or lakeshore through implementation of BMPs. Dischargers may implement structural or nonstructural BMPs as required to attain a progressive reduction in the amount of trash in Machado Lake.

The TMDL Implementation Plan provides a schedule for responsible jurisdictions to implement full capture systems, MFAC programs, and BMPs to comply with the progressive trash reduction schedule. Key provisions of the Implementation Plan include:

- Baseline Waste Load and Load Allocations based on a reference/antidegradation approach;
- Trash monitoring to provide data to revise Baseline Waste Load and Load Allocations, assess effectiveness of BMPs and trash abatement programs, and assess levels of trash in Machado Lake;
- A conditional waiver of waste discharge requirements for nonpoint source dischargers who implement MFAC programs; and
- TMDL Reconsideration by the Regional Board to revise Baseline Waste Load and Load Allocations and the minimum frequency of the MFAC program.

TMDL compliance is assessed in accordance with Dischargers' implementation of programs for full capture or MFAC and attainment of the progressive trash reductions in accordance with the schedules below (Tables 9 and 10).

Baseline Waste Load and Load Allocations

If responsible jurisdictions do not use their TMRP to derive a new trash generation rate and acceptable Baseline Load Allocations, the LAs may be based on a reference system/antidegradation approach using data from the City of Calabasas, normalized to the subwatershed area in the vicinity of Machado Lake. Similarly, if responsible jurisdictions do not use their TMRP to derive a new trash generation rate and acceptable Baseline Waste Load Allocations, WLAs may be based on studies conducted as part of the LA River Trash TMDL. The "reference system/anti-degradation approach" means that on the basis of historical trash generation rates at an existing monitoring location most similar to Machado Lake, an amount of trash discharged to Machado Lake is permitted initially under the TMDL schedule. The allowable amount of trash is set such that (1) water quality at any site is at least as good as at the designated reference site and (2) there is no degradation of existing water quality based on existing amounts of trash.

Trash Monitoring

The TMDL includes monitoring based on a plan developed by responsible jurisdictions and approved by the Executive Officer of the Regional Board. Minimum requirements for trash monitoring include assessment and quantification of trash collected from the surfaces and shoreline of Machado Lake. The monitoring plan shall provide details of the frequency, location, and reporting of trash monitoring for each lake. Responsible jurisdictions shall propose a metric (e.g., weight, volume, pieces of trash) to measure the amount of trash in the lake and on the land area surrounding the lake. Responsible jurisdictions may include other metrics to provide data for revision of the Baseline Waste Load and Load Allocations, determine effectiveness of BMPs, and assess compliance with the TMDL. Responsible Jurisdictions may coordinate their trash monitoring activities for Machado Lake. Monitoring requirements are described in greater detail in Section X.

Reconsideration of Revised Baseline Waste Load and Load Allocations

Baseline Waste Load and Load Allocations may be based on a reference approach. For responsible jurisdictions, Baseline Waste Load Allocations may be based on studies conducted as part of the LA River Trash TMDL. The Baseline Load Allocations for nonpoint source responsible jurisdictions may be based on data from recent trash generation studies from the City of Calabasas. Site-specific conditions at Machado Lake may differ from conditions of the LA River Trash TMDL Study and the City of Calabasas studies. As a result, it is recommended that responsible jurisdictions use the data from their TMRP in order to derive a site specific trash generation rate and Baseline Waste Load and Load Allocations. The Baseline Waste Load and Load allocations are used as the basis for the progressive reduction of trash in the lake for both point and nonpoint sources and represent the maximum amount of trash that can be discharged in conjunction with partial capture systems for point sources and the programs for Minimum Frequency of Assessment and Collection for nonpoint sources.

<u>Implementation of Load and Waste Load Allocations</u>

TMDL implementation may require BMPs to meet the progressive trash schedule. BMPs may be implemented through stormwater permits or a conditional waiver from waste discharge requirements for nonpoint source dischargers. Point source dischargers will implement BMPs in accordance with Waste Load Allocations incorporated into MS4 permits. Point sources may alternatively implement full capture systems or a program for minimum frequency of trash assessment and collection to be deemed in compliance with Waste Load Allocations.

A. Implementation and Compliance for Point Sources

Discharge of trash from storm drains to Machado Lake will be regulated through the Municipal NPDES Storm Water Permit for Los Angeles County and the Caltrans stormwater Permit (Table 7).

Watershed	Analytical Units	Responsible Jurisdictions
Dominguez	Machado Lake	1. Carson
Channel		2. Lomita
		3. City of Los Angeles
		4. Los Angeles County
		5. Los Angeles County
		Flood Control District
		6 Palos Verdes Estates
		7. Rancho Palos Verdes
		8. Redondo Beach
		9. Rolling Hills
		10. Rolling Hills Estates
		11. Torrance
		12. Caltrans

Table 7. Point Source Responsible Jurisdictions – Machado Lake

There are two alternatives for responsible jurisdictions to achieve compliance with waste load allocations. As established in the Los Angeles River trash TMDL, point source dischargers can implement full capture systems to comply with the TMDL. Point source discharges may also implement a MFAC program.

1. Full Capture Treatment Systems

The amount of trash discharged to the lake by an area serviced by a full-capture system will be considered to be in compliance with the final Waste Load Allocation for the drainage area, provided that the Full Capture Systems are adequately sized, maintained and maintenance records are available for inspection by the Regional Board.

A full capture system is any single device or series of devices that traps all particles retained by a 5 mm mesh screen and has a design treatment capacity of not less than the peak flow rate Q resulting from a one-year, one-hour storm in the subdrainage area. Rational equation is used to compute the peak flow rate: $Q = C \times I \times A$, where Q = design flow rate (cubic feet per second, cfs); C = runoff coefficient (dimensionless); I = design rainfall intensity (inches per hour, data collected by Ventura County Watershed Protection District, available at www.vcwatershed.org/hydrodata/htdocs/static, may be referenced), and A = subdrainage area (acres).

Compliance with TMDL schedule for full capture systems will be based on a percentage of the Machado Lake subwatershed that are drained by storm drain systems (i.e., point source area). The TMDL Implementation Plan provides a total of eight years to install full capture systems (Table 9). Compliance with the final Waste Load Allocation will be assumed wherever Full Capture Systems are installed in the storm drains discharging to the lake. The installation of a Full Capture System by a discharger does not establish any presumption that the system is adequately sized, and the Regional Board will review sizing and other data in the future to validate that a system satisfies the criteria established in this TMDL for a Full Capture System.

2. Program for Minimum Frequency of Assessment and Collection (MFAC)

Compliance with the final waste load allocations may also be attained whenever the minimum frequency for assessment and collection is implemented by responsible jurisdictions in conjunction with implementation of BMPs that attain the baseline waste load allocations. For the Machado Lake, the minimum frequency is daily. Assessment will be conducted at accessible areas and the outlet of the lake as defined in the Trash Monitoring and Reporting Plan. Collection is defined as removing 100% of the trash found on the lake and lakeshore and depositing it in a trash receptacle for proper disposal. If amount of trash collected exceeds Baseline Waste Load Allocations, then responsible jurisdictions must implement structural and/or non-structural BMPs to ensure that trash loaded to lake is not increasing over time. Progressive reductions in trash will be calculated as follows:

At the effective date of the TMDL, the Baseline Waste Load Allocations will apply based on data collected in the LA River Trash TMDL Study. The first compliance point will be at the end of the third year with Waste Load Allocations equal to a 10% reduction of the amount of trash in the Baseline Waste Load Allocation. Compliance thereafter will be evaluated at the end of each successive storm season with Waste Load allocations equal to successive 20% reductions of the Baseline Waste Load Allocation (Table 10).

Dischargers will be deemed in compliance with the final Waste Load Allocation upon results of the trash monitoring and reporting program demonstrating that any trash accumulating between MFAC events is not causing deleterious effects on the beneficial uses of Machado Lake. The amount of trash accumulated on the lake and lakeshore between MFAC events must progressively decline by 50% from the baseline WLA over eight years. If the amount of trash accumulated does not progressively decrease, then responsible jurisdictions must implement additional structural and/or non-structural BMPs or increase frequency of MFAC to ensure reductions.

The Regional Board may revise the TMDL schedule and the minimum frequency of the MFAC program based on the results of the trash monitoring and reporting program.

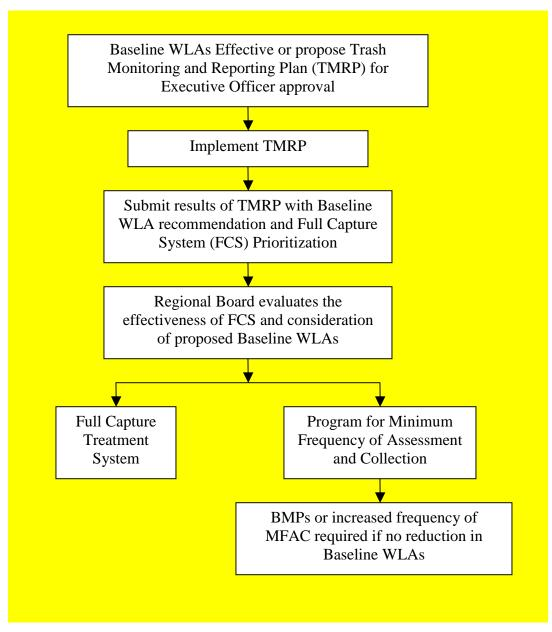


Figure 5. Implementation Flowchart for Point Sources

B. Implementation and Compliance for Nonpoint Sources

Two primary federal statutes establish framework in California for addressing nonpoint source (NPS) water pollution: Section 319 of the Clean Water Act (CWA) of 1987 and Section 6217 of the Coastal Zone Act Reauthorization Amendments of 1990 (CZARA). In accordance with these statutes, the state assesses water quality associated with nonpoint source pollution (NPS) and develops programs to address NPS. In 2004, The State Water Resource Control Board (SWRCB), in its continuing efforts to control NPS pollution in California, adopted the Plan for California's Nonpoint Source Pollution Control Program (NPS Program Plan). The NPS Program Plan prescribes implementation and monitoring of Best Management Practices to address nonpoint source pollution.

To implement this TMDL for nonpoint source dischargers, the Regional Board, with the adoption of this TMDL, waives waste discharge requirements for nonpoint source dischargers who submit a MFAC program for approval by the Executive Officer. The MFAC program includes a trash assessment of trash on the surface or shoreline of Machado Lake, collection of all visible trash that accumulates on the surface or shoreline of Machado Lake, implementation of BMPs to attain a progressive reduction of the amount of trash collected at each collection event. Conditional waivers identify areas where best management practices need to be upgraded to attain water quality objectives in receiving waters. The monitoring plan submitted by responsible jurisdictions will provide data to revise the Baseline Load Allocation. The annual reduction from the Baseline Load Allocation serves as the criteria of allowable trash to be collected from the lake.

Watershed	Analytical Units	Responsible Jurisdictions
Dominguez	Machado Lake	1. City of Los Angeles
Channel		

Table 8. Nonpoint Source Responsible Jurisdictions - Machado Lake

Load Allocations shall be implemented through either (1) a conditional waiver from waste discharge requirements, or (2) an alternative program implemented through waste discharge requirements or an individual waiver or another appropriate order of the Regional Board.

Non-point source dischargers may achieve compliance with the LAs by implementing a MFAC/BMP program approved by the Executive Officer. Responsible jurisdictions that are listed as both point and nonpoint sources will be deemed in compliance with both the WLAs and LAs if an MFAC/BMP program, approved by the Executive Officer, is implemented.

The MFAC/BMP Program includes an initial minimum frequency of trash assessment and collection and suite of structural and/or nonstructural BMPs. The MFAC/BMP program shall include collection and disposal of all trash found in the water and on the shoreline. Responsible jurisdictions shall implement an initial suite of BMPs based on current trash management practices in land areas that are found to be sources of trash to Machado Lake. For Machado Lake, the initial minimum frequency shall be set as follows:

- 1. Five days per week on the shoreline and in the Ken Malloy Harbor Regional Park.
- 2. Twice per week on waters of Machado Lake.

Assessment will be conducted at accessible areas and the outlet of the lake as defined in the Trash Monitoring and Reporting Plan. Collection is defined as picking up 100% of trash and depositing it in a trash receptacle for proper disposal. All trash collected during the implementation of the MFAC, including trash from any channel cleaning and dredging operations, will be disposed of properly according to existing policies and regulations.

At the end of the implementation period, a revised MFAC/BMP program may be required if the Executive Officer determines that the amount of trash accumulating between collections is causing nuisance or otherwise adversely affecting beneficial uses. Specifically, the Executive Officer may approve or require a revised assessment and collection frequency and definition of the critical conditions under the waiver:

- (a) To prevent trash from accumulating in deleterious amounts that cause nuisance or adversely affect beneficial uses between collections;
- (b) To reflect the results of trash assessment and collection;
- (c) If the amount of trash collected does not show a decreasing trend, where necessary, such that a shorter interval between collections is warranted; or
- (d) If the amount of trash collected is decreasing such that a longer interval between collections is warranted.

With regard to (a), (b) or (c), above, the Executive Officer is authorized to allow responsible jurisdictions to implement additional structural or non-structural BMPs in lieu of modifying the monitoring frequency.

Alternatively, responsible jurisdictions may propose, or the Regional Board may impose, an alternative program which would be implemented through waste discharge requirements an individual waiver, a cleanup and abatement order, or any other appropriate order or orders, provided the program is consistent with the assumptions and requirements of the reductions described in Table 10, below.

The Regional Board is adopting a Conditional Waiver for trash in Machado Lake at the same time as this TMDL. The Conditional Waiver provides a regulatory structure whereby continued monitoring and iterative BMPs are deployed to attain zero trash within the TMDL Implementation Schedule. Based on the trash generation rate derived from the TMRP after the second year of implementation, the Regional Board will consider the proposal of a site specific Load Allocation for Machado Lake (Table 10).

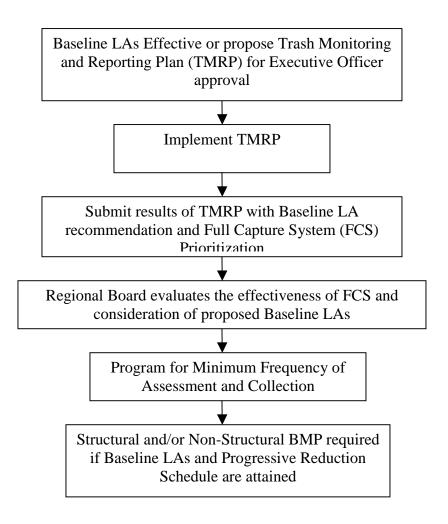


Figure 6. Implementation Flowchart for Nonpoint Sources

C. Coordinated Compliance

Responsible jurisdictions for this TMDL include both point source and nonpoint source dischargers. Compliance with the TMDL may be based on a coordinated Monitoring and Reporting work plan that outlines TMDL responsibilities for each responsible jurisdiction. Dischargers interested in coordinated compliance shall submit a Coordinated Monitoring and Reporting Compliance plan that outlines BMPs that will be implemented and the schedule for implementing the BMPs and MFAC program.

D. Non-Structural BMPs

A wide variety of methods possibly alleviating trash impairment to Machado Lake are listed below. Responsible jurisdictions shall propose the monitoring plan as well as the mitigation measures incorporating an individual method or combinations to progressively reduce nonpoint source trash. Non-structural BMPs may provide advantages over structural full capture systems in areas that are not extensively drained by municipal separate stormwater sewer systems. Foremost, institutional controls offer other societal benefits associated with reducing litter in our city streets, parks and other public areas. The capital investment required to implement non-structural BMPs is generally less than for full capture systems.

Litter Control

It is noted that ordinances prohibiting littering are already in place in the area of Machado Lake. For example, Los Angeles County, Caltrans, and the California Vehicle Code prohibit littering on public and private properties, including highways and streets.

"No person shall cause any refuse, rubbish, food waste, garbage, or any other discarded or abandoned objects to be littered, thrown, deposited, placed, left, accumulated, maintained or kept in or upon any street, alley, sidewalk, storm drain, inlet, catch basin, conduit, drainage structure, place of business, or upon any public or private property except when such materials are placed in containers, bags, recycling bins, or other lawfully established waste disposal facilities protected from stormwater or runoff." (Los Angeles County Ordinance 12.80.440)

"No one may throw or discharge onto the highway or adjacent area any lighted or unlighted cigarette, cigar, match, or flaming or glowing substance." (Caltrans Vehicle Code, Section 23111)

"No one may throw or deposit on the highway any garbage or substance likely to injure or damage traffic using the highway, or any noisome, nauseous, or offensive matter of any kind. It also prohibits the placement of any rock, refuse, or dirt within the highway right of way." (Caltrans Vehicle Code, Section 23112)

"No person in any vehicle and no pedestrian shall throw or discharge from or upon any road or highway or adjoining area, public or private, any lighted or nonlighted cigarette, cigar, match, or any flaming or glowing substance." (California Vehicle Code, Section 23111)

"No person shall throw or deposit, nor shall the registered owner or the driver, if such owner is not then present in the vehicle, aid or abet in the throwing or depositing upon any highway any bottle, can, garbage, glass, nail, offal, paper, wire, any substance likely to injure or damage traffic using the highway, or any noisome, nauseous, or offensive matter of any kind." (California Vehicle Code, Section 23112)

"No person shall place, deposit or dump, or cause to be placed, deposited or dumped, any rocks, refuse, garbage, or dirt in or upon any highway, including any portion of the right-of-way thereof, without the consent of the state or local agency having jurisdiction over the highway." (California Vehicle Code, Section 23112)

Trash Receptacles

Most of trash disposed of on the ground may result from the lack of trash receptacles. Installing trash receptacles can reduce nonpoint trash loadings. The receptacles shall be visible

and conveniently reachable for all park users. During the picnic seasons, sufficient trash and hot coal receptacles in the picnic area should be provided. Receptacles shall equip with lids to prevent the wildlife browsing through or the wind re-mobilizing the trash inside. Receptacles may be decorated but shall not cause visual intrusion to the background environment.

Varieties of land uses determine the proper locations and necessary density of the trash receptacles. More receptacles are needed along trails, near park entrances and exits, adjacent to picnic areas or areas with higher activity frequencies. Sanitation should be maintained to avoid nuisances.

Enforcement of Litter Laws

The existing litter laws shall be post in the prominent location for the park users or resident to understand the regulations. It is to be noted that ordinances that prohibit litter are already in place in most cities because cities recognize that trash has become a pollutant in the storm drain system when exposed to storm water or any runoff, and prohibit the disposal of trash on public land.

Patrolling or designated personnel shall have authorities to illustrate, execute, and enforce the litter laws. The effectiveness of enforcement should be monitored.

Trash Bags

Trash bags may be provided at the park entrance for visitors to keep their trash contained. Trash bags should be available at designated locations for park users to collect after their activities or pets.

The concept of trash bags originates from the trash bags offered in the Los Angeles mass transportation system which provides trash bags in the buses for passengers to keep the buses clean. This program may be more effective if it combines with other encouragement. The effectiveness shall be monitored by finding the use of these trash bags in the trash collectors or trash receptacles.

Street Sweeping

Street sweeping is one of most effective methods to keep debris, vegetation wastes, and trash away from catch basins. Although the correlation between street sweeping frequency and amount of trash collected in the waterbody is not confirmed in the Machado Lake area, it is convincing that more street sweeping will allow less trash to be flushed by stormwater to the catch basins, and to be discharged to waterbodies of concern.

Most responsible jurisdictions have been undergoing or have had contracts with Los Angeles County for street sweeping program. In the County's unincorporated areas, street sweeping frequency may be increased to reduce trash loading.

Public Education

Public education refers to posting information, giving presentation, or conducting direct or indirect communication with individuals. This outreach should be applied to public entities such as city halls, schools, community centers, senior centers, and to private meeting/activity locations.

The educational materials should include the relevant ordinances, the importance of protecting environment, possible environmental and biological impacts from pollution, and the necessary response if pollution occurs.

Community Involvement

Involving communities may be more effective in promoting the importance of protecting water quality and environment. The bonding between residents and community makes the community more influential in educating residents of right concepts. Communities can organize activities to illustrate that environmental protection involves every individual's continuous efforts.

Recycling Program

A Recycling program shall be developed to minimize trash sources in the vicinity of the waterbody of concern.

Reporting System

Patrol personnel, park users, or residents should report accumulation of trash or illegal disposal of trash to the waterbodies and their adjacent areas. Information with a toll-free number and communication devise shall be conveniently available near the waterbodies for timely reporting. Responsible jurisdictions, after receiving reports, should conduct inspections to formulate proper cleanup actions.

Stencil

Stencils are to remind the residents and park users of the importance of maintaining water quality and of the existing ordinances. Signs should be placed in prominent locations where most people will view them, and should contain appropriate symbols as well as clear written messages, and cite the appropriate federal, state and county codes including the largest possible penalty amount for violation of codes.

Consideration of Picnic Area Relocation

Trash found in the waterbodies may be the results of stormwater flushing or wind remobilizing trash originally disposed of around picnic areas. If stormwater or wind is the dominant factor causing trash impairment, and trash is constantly found near picnic areas, it may be a solution to reconsider the proper location of picnic area.

The further the picnic area away from waterbodies, the longer time or more mobilization energy it needs from stormwater or wind to carry trash to waterbodies of concerns. Trash may be cleaned before reaching waterbodies. A proper monitoring period to analyze the cause of trash is necessary prior to considering this option.

Imposition of Trash Tax

The trash often discovered on or adjacent to the waterbodies is convenient paper or plastic food or beverage containers, plastic bottles, paper plates, aluminum cans, or plastic bags. This trash shares the same characteristics as packaging utilized in the fast food stores. The evidence of trash causing the waterbody impairment may be used to justify an increase in retail price of disposable food or beverage packaging to compensate the potential environmental

impacts. The additional tax income can contribute to preventive or cleanup actions for the designated waterbody of concern.

Cooperation of Potential Sources of Trash

Stores carrying goods considered potential sources of trash to the waterbody or its adjacent areas can advise their patrons to handle the packaging, residuals or any trash parts in an environmentally friendly manner. Similar to the stencils, signs with clear language containing ordinances, and a penalty of violation should be posted near the cashier, exit and parking lot.

Surveillance Camera

Surveillance cameras can be installed to monitor the water quality and any illegal disposal which may require immediate cleanup. They can also be used to enforce the littering laws if necessary.

Tax Benefit by Adopting Waterbodies, Parks, etc.

This concept is adapted from "adopt a highway" program. The participation from industries in the vicinity of lakes, rivers, or creeks, will help the responsible jurisdictions to maintain the cleanliness of the environment, and increase the cleaning frequency. Industries or any entities that contribute resources, time, or efforts to keep the environment clean could be encouraged by having tax benefit.

E. Implementation Schedule

The TMDL Implementation Schedule is designed to provide responsible jurisdictions flexibility to implement structural and non-structural BMPs to address trash impairments of Machado Lake. Implementation consists of development of monitoring plans by responsible jurisdictions, implementation of the Executive Officer approved Trash Monitoring and Reporting Plan, development of a Trash BMP Implementation Plan, implementation of the Executive Officer approved Trash BMP Implementation Plan. The Regional Board will reconsider the Baseline Waste Load and Load Allocation two years after the effective date of the TMDL.

Task No.	Task	Responsible Jurisdiction	Date
1	Submit Trash	California Department of	6 months
	Monitoring and	Transportation (Caltrans) and	from effective
	Reporting Plan,	Municipal Separate Storm Sewer	date of TMDL.
	including a plan	System (MS4) Permittees including: Los	If a plan is not
	for defining the	Angeles County, Los Angeles County	approved by
	trash baseline	Flood Control District, and the Cities of	the Executive
	WLA and a	Carson, Lomita, Los Angeles, Palos	Officer within
	proposed	Verdes Estates, Rancho Palos Verdes,	9 months, the
	definition of	Redondo Beach, Rolling Hills, Rolling	Executive
	"major rain event".	Hills Estates, and Torrance	Officer will
			establish an
			appropriate

Table 9. Full Capture Implementation Schedule

			monitoring
			monitoring plan.
2	Implement Trash	California Department of	6 months
~	Monitoring and	Transportation (Caltrans) and	from receipt of
	Reporting Plan.	Municipal Separate Storm Sewer	letter of
	Troporting Fram.	System (MS4) Permittees including: Los	approval from
		Angeles County, Los Angeles County	Regional
		Flood Control District, and the Cities of	Board
		Carson, Lomita, Los Angeles, Palos	Executive
		Verdes Estates, Rancho Palos Verdes,	Officer, or the
		Redondo Beach, Rolling Hills, Rolling	date a plan is
		Hills Estates, and Torrance	established by
			the Executive
			Officer.
3	Submit results of	California Department of	2 years from
	Trash Monitoring	Transportation (Caltrans) and	receipt of
	and Reporting	Municipal Separate Storm Sewer	letter of
	Plan, recommend	System (MS4) Permittees including: Los	approval for
	trash baseline	Angeles County, Los Angeles County Flood Control District, and the Cities of	the Trash Monitoring
	WLA, and propose Full Capture	Carson, Lomita, Los Angeles, Palos	and Reporting
	System	Verdes Estates, Rancho Palos Verdes,	Plan from
	prioritization.	Redondo Beach, Rolling Hills, Rolling	Regional
	prioritization.	Hills Estates, and Torrance	Board
		Timo Estates, and Torrance	Executive
			Officer.
4	Installation of Full	California Department of	Four years
	Capture Systems	Transportation (Caltrans) and	from effective
	to achieve 20%	Municipal Separate Storm Sewer	date of TMDL.
	reduction of trash	System (MS4) Permittees including: Los	
	from Baseline	Angeles County, Los Angeles County	
	WLA*.	Flood Control District, and the Cities of	
		Carson, Lomita, Los Angeles, Palos	
		Verdes Estates, Rancho Palos Verdes,	
		Redondo Beach, Rolling Hills, Rolling Hills Estates, and Torrance	
5	Installation of Full	California Department of	Five years
	Capture Systems	Transportation (Caltrans) and	from effective
	to achieve 40%	Municipal Separate Storm Sewer	date of TMDL.
	reduction of trash	System (MS4) Permittees including: Los	
	from Baseline	Angeles County, Los Angeles County	
	WLA*.	Flood Control District, and the Cities of	
		Carson, Lomita, Los Angeles, Palos	
		Verdes Estates, Rancho Palos Verdes,	
		Redondo Beach, Rolling Hills, Rolling	
		Hills Estates, and Torrance	
6	Evaluate the	Regional Board.	Five years
	effectiveness of		from effective
	Full Capture		date of TMDL.
	Systems, and		
	reconsider the		

	WLA.		
7	Installation of Full	California Department of	Six years from
	Capture Systems	Transportation (Caltrans) and	effective date
	to achieve 60%	Municipal Separate Storm Sewer	of TMDL.
	reduction of trash	System (MS4) Permittees including: Los	
	from Baseline	Angeles County, Los Angeles County	
	WLA*.	Flood Control District, and the Cities of	
		Carson, Lomita, Los Angeles, Palos	
		Verdes Estates, Rancho Palos Verdes,	
		Redondo Beach, Rolling Hills, Rolling	
		Hills Estates, and Torrance	
8	Installation of Full	California Department of	Seven years
	Capture Systems	Transportation (Caltrans) and	from effective
	to achieve 80%	Municipal Separate Storm Sewer	date of TMDL.
	reduction of trash	System (MS4) Permittees including: Los	
	from Baseline	Angeles County, Los Angeles County	
	WLA*.	Flood Control District, and the Cities of	
		Carson, Lomita, Los Angeles, Palos	
		Verdes Estates, Rancho Palos Verdes,	
		Redondo Beach, Rolling Hills, Rolling	
		Hills Estates, and Torrance	_
9	Installation of Full	California Department of	Eight years
	Capture Systems	Transportation (Caltrans) and	from effective
	to achieve 100%	Municipal Separate Storm Sewer	date of TMDL.
	reduction of trash	System (MS4) Permittees including: Los	
	from Baseline	Angeles County, Los Angeles County	
	WLA*.	Flood Control District, and the Cities of	
		Carson, Lomita, Los Angeles, Palos	
		Verdes Estates, Rancho Palos Verdes,	
		Redondo Beach, Rolling Hills, Rolling	
		Hills Estates, and Torrance	

^{*}Compliance with percent reductions from the Baseline WLA will be assumed wherever full capture systems are installed in corresponding percentages of the conveyance discharging to Machado Lake. Installation will be prioritized based on the greatest point source loadings

Table 10. Minimum Frequency Assessment and Collection Implementation Schedule

Task No.	Task	Responsible Jurisdiction	Date
1	Conditional Waiver in effect.	City of Los Angeles	Regional Board adoption of TMDL.
2	Submit Notice of Intent to Comply with Conditional Waiver of Discharge	City of Los Angeles	Six months from TMDL effective date.

	Requirements, including MFAC/BMP Program and Trash Monitoring and Reporting Plan.		
3	Implement MFAC/BMP Program.	City of Los Angeles	Six months from receipt of Notice of Acceptance from Regional Board Executive Officer.
4	Submit annual TMRP reports including proposal for revising MFAC/BMP for Executive Officer approval.	City of Los Angeles	Two years from effective date of TMDL, and annually thereafter.
5	Reconsideration of Trash TMDL based on evaluation of effectiveness of MFAC/BMP program.	Regional Board.	Five years from effective date of TMDL.

^{*} At Task 3, all Responsible Jurisdictions must be attaining the zero trash target after each required trash assessment and collection event. At Task 4, all Responsible Jurisdictions must demonstrate full compliance and attainment of the zero trash target between the required trash assessment and collection events. Based on Responsible Jurisdiction monitoring reports, the Executive Officer may adjust the minimum frequency of assessment and collection as necessary to ensure compliance between the required trash assessment and collection events.

F. Reasonably Foreseeable Environmental Impacts from TMDL Implementation

An accompanying CEQA Substitute Environmental Document (SED) analyses the potential negative environmental impacts of compliance with the trash TMDL based on the implementation strategies discussed above. According to responsible jurisdictions implementing previous Trash TMDL requirements by installing catch basin inserts and vortex separation devices, it was found the most significant environmental impacts result from construction activities associated with installation and maintenance activities. The primary construction impacts are caused by concrete and electrical work, and in some areas, earth work associated

with structural improvements. The environmental impacts are resulting from maintaining, removing and disposing trash from structural treatment systems. Both constructional and environmental impacts may be mitigated by available technologies.

Regarding cumulative impacts, it is noted that both the construction and maintenance activities are in small, discrete, discontinuous areas over a short duration. Consequently, cumulative impacts are not significantly exacerbated from the sum of individual project impacts. Project level environmental analysis for implementation of structural methods will likely be conducted by responsible jurisdictions and responsible jurisdictions under notices of exemption. Categorical exemptions will be based on the nature of the projects including:

- -Minor alteration of existing public structures involving negligible expansion of an existing facility.
- -Modifications of existing storm drain system and addition of environmental protection devices in existing structures with negligible or no expansion of use.
- -Modifications to sewers constructed to alleviate a high potential or existing public health hazard.

The analysis concludes that the implementation of this TMDL will result in water quality improvement in Machado Lake, but may be associated with temporary or permanent localized adverse impacts to the environment. While specific projects employed to implement the TMDL may have significant impacts, these impacts may be limited, short-term or mitigated through effective design and scheduling. Under circumstances that none of alternatives or mitigation measures is available to mitigate the environmental impact caused by implementation of this Trash TMDL, implementing this Trash TMDL would outweigh the unavoidable adverse environmental effects because the minimum foreseeable environmental impacts shall be addressed by project level planning, construction, and operation methods as described in the CEQA SED.

X. Monitoring

Assessment and monitoring of trash are key components of the TMDL. The goal of trash monitoring is to collect representative data from across the watershed that can be used to refine Baseline Load and Waste Load Allocations, effectively site and design BMPs, including full capture systems, and determine compliance with Waste Load and Load Allocations. Monitoring activities and results, including implementation and effectiveness of BMP implementation, will be reported and submitted to the Regional Board on an annual basis. Responsible jurisdictions will be required to propose and implement a Trash Monitoring and Reporting Plan approved by the Executive Officer.

The Trash Monitoring and Reporting Plan will describe the methodologies that will be used to assess and monitor trash in Machado Lake, and if applicable land areas in the vicinity of Machado Lake. Regional Board staff finds that monitoring protocols prescribed by the Rapid Trash Assessment are appropriate for this TMDL. Elements of the trash Monitoring and Reporting Plan are described below.

- Monitoring Plan. Responsible jurisdictions will submit a Trash Monitoring and Reporting Plan with the proposed monitoring sites and at least two additional alternate monitoring locations. The Work Plan must include maps of the drainage and storm drain data, and locations where most trash accumulated on the waterbody and on the vicinities for nonpoint sources for each proposed and alternate monitoring location. The monitoring plan(s) will be submitted to the Regional Board according the TMDL Implementation Schedule. The Regional Board's Executive Officer will have full authority to review the monitoring plan(s), to modify the plan, to select among the alternate monitoring sites, and to approve or disapprove the plan(s).
- <u>Jurisdiction</u>. Allocations will be permitted through storm water permits or by a Conditional Waiver. For this reason, each responsible jurisdiction must provide the Regional Board list of entities located within their municipal boundaries that are outside of their jurisdiction including state or federal lands and facilities.
- <u>Data Collection.</u> Baseline data may be collected over a period of two years.
 Although the amount of trash deposited into the waterbodies through storm drains or from nonpoint sources may depend on rainfall patterns and winds, monitoring will include dates in both the rainy season and the dry season. The Los Angeles County Department of Public Works defines the rainy season as spanning from October 15 to April 15.
- <u>Unit of Measure</u>. Data will be reported in a single unit of measure that is reproducible and measures the amount of trash, irrespective of water content (e.g., compacted volume based on a standardized compaction rate, dry weight, etc.). The responsible jurisdictions may select the unit. The unit of measure used during Baseline Monitoring also will be used during Implementation for determining compliance with Waste Load Allocations and Load Allocations.
- <u>Vegetation</u>. The responsible jurisdictions may exclude vegetation from their reported discharge except where there is evidence that the vegetation is the result of the illegal discharge of yard waste. However, all monitoring data must be reported uniformly (either with or without vegetation). If the responsible jurisdictions include vegetation in the discharges reported during Baseline Monitoring, they will be obligated to include natural vegetation in their reports of discharge during Implementation.
- <u>Disposal of Collected Trash</u>. Trash captured during the monitoring plan must be disposed of in accordance with all applicable laws and regulations.
- Location. Trash monitoring on the surface and lake shore of Machado Lake shall be focused on visible trash at representative and critical locations determined by the Discharger and approved by the Executive Officer in the Trash Monitoring and Reporting Plan. Locations for trash assessment shall include, but not be limited to locations where trash enters and exits the lake, accumulates on the lakeshore, and areas of recreational access and wildlife habitat. Trash assessment of the lake and

lakeshore shall include the type of trash, amount of trash according to a metric proposed and approved in the Monitoring and Reporting Workplan.

- Representative Data. In an effort to provide representative data in revising Baseline
 Waste Load Allocation and Baseline Load Allocation, the minimum requirements
 to establish the Trash Monitoring and Reporting Plan include:
 - The plan would provide representative data from across the watershed.
 - The plan would provide data in units that were easily reproducible and would be comparable with data to be collected during the Implementation Phase.
 - The Baseline Waste Load Allocation and Baseline Load Allocation may be revised from data generated from the plan.
- <u>Land Use Areas</u>. Dischargers may propose trash monitoring according to Land Use Areas in the vicinity of Machado Lake. Monitoring data can be used to establish specific trash generation rates per land use for siting and design of BMPs. For Machado Lake the land use categories that can be monitored are:
 - High density residential, and
 - Open space and recreation.

The requirements and milestone dates related to the Trash Monitoring and Reporting Plan are summarized in Table 11.

Task	Completion Date
Submit Trash Monitoring and Reporting Plan, including a plan for defining the trash baseline WLA and a proposed definition of "major rain event".	6 months from effective date of TMDL. If a plan is not approved by the Executive Officer within 9 months, the Executive Officer will establish an appropriate monitoring plan.
Implement Trash Monitoring and Reporting Plan.	6 months from receipt of letter of approval from Regional Board Executive Officer, or date a plan is established by the Executive Officer.
Submit results of Trash Monitoring and Reporting Plan, recommend trash baseline WLA, and propose Full Capture System prioritization.	2 years from receipt of letter of approval for the Trash Monitoring and Reporting Plan from Regional Board Executive Officer.

Table 11. Trash Monitoring and Reporting Plan Due Dates

In addition to the general monitoring requirements, two TMDL Monitoring Strategies are outlined below for the proposed compliance options.

1. Monitoring of full capture devices.

Monitoring of full capture devices focuses on description and quantification of trash collected by the full capture devices and assessment of full capture device effectiveness in reducing trash in and on the shoreline of Machado Lake. The Monitoring and Reporting Plan will describe how trash collected from full capture devices will be quantified and how trash reductions in the lake and on the lakeshore will be assessed.

2. Minimum Frequency of Assessment and Collection

Responsible jurisdictions must identify at least 5 monitoring locations within the perimeter of the lake, including two (2) locations where trash was always present according to the records. The plan should describe how proposed monitoring locations will demonstrate how all visible trash on the lake and lakeshore can be assessed and collected. The MFAC is daily for Machado Lake

An additional 5 locations on the lake vicinity or in the park that are suspected to have the most trash deposited on the ground shall also be checked on a daily basis. Responsible jurisdictions must collect 100% of the trash accumulated between MFAC events.

The report submitted for Regional Board's review must contain information, including but not limited to dates of inspection, descriptions of trash types, estimate of trash quantity if weighting is not available, and immediate action of trash removal. At least one photo at each designated observation location per month must be taken and attached in the report to support the observation.

XI. Future Growth

It is reasonably foreseeable that as the population density in areas near Machado Lake increases, the trash loads to the lake will increase. The TMDL addresses potential increased trash loading from future growth through several mechanisms including a numeric target of zero trash, WLAs and LAs of zero trash, and TMDL compliance mechanisms such as full capture systems and a specified minimum frequency of patrolling and trash collection.

XII. Cost Considerations

Porter-Cologne Section 13241(d) requires staff to consider costs associated with the establishment of water quality objectives. The TMDL does not establish water quality

objectives, but is merely a plan for achieving existing water quality objectives. Therefore cost considerations required in Section 13241 are not required for this TMDL.

The purpose of this cost analysis is to provide the Regional Board with information concerning the potential cost of implementing this TMDL and to addresses concerns about costs that have been raised by responsible parties. This section takes into account a reasonable range of economic factors in fulfillment of the applicable provisions of the California Environmental Quality Act (Public Resources Code Section 21159.)

An evaluation of the costs of implementing this Trash TMDL amounts to evaluating the costs of preventing trash from getting from the storm drain to Machado Lake. This brief report gives a summary overview of the costs associated with the most likely ways the responsible jurisdictions will achieve the required reduction in discharges to the storm drain system. Such an analysis would be incomplete if it failed to consider the existing cost that presently is transferred to "innocent" downstream communities. There is an unquantified cost to aquatic life within Machado Lake and the Ocean.

Cost of Implementing Trash TMDL

The reference provided by Los Angeles County indicated that it cost more than 4 million dollars to clean trash from 31-mile beaches annually. City of Long Beach, at the mouth of the Los Angeles River, also spent almost 1 million dollars annually for storm debris accumulated in the Long Beach Harbor. These expenses should be taken into consideration while calculating the potential cost of implementing Trash TMDL.

The cost of implementing this TMDL will range widely, depending on the method that the responsible parties select to meet the Waste Load and Load Allocations. Arguably, enforcement of existing litter ordinances could be used to achieve the final Waste Load Allocations at minimal or no additional cost. The most costly approach in the short-term is the installation of full capture systems on all discharges to Machado Lake.

Most of the information presented herein consists of catch basin inserts, structural vortex separation devices and end of pipe nets. We are considering the costs associated with preventing the disposal of trash into the waterbodies of concern.

Regardless of the method(s) used, costs associated with the gradual decrease of the amount of trash in the waterbodies, and the maintenance of the Machado Lake and its tributaries free of trash include monitoring and implementation costs. Any device chosen for monitoring trash or removing trash from storm drain, regardless of its installation costs, will also be associated with labor costs.

We are looking at several methods separately, from retrofitting all the catch basins in the urbanized portion of the watershed, to using solely structural full capture methods.

1. Catch Basin Inserts

At a cost of around \$800 per insert, catch basin inserts are the least expensive structural treatment device in the short term. However, because they are not a full capture method, they must be monitored frequently and must be used in conjunction with street sweeping.

Due to the lack of numbers of catch basins in the vicinity of Beardsley Wash and Revolon Slough, the average density of 123 catch basin per square miles based on the reference provided by Los Angeles County Department of Public Works was applied to this subwatershed.

Approximately 2,255 catch basins are estimated in this subwatershed. Assuming all catch basin insert will be installed in five years after the effective date of this TMDL, and the operation and maintenance expense is 50% of the installation cost.

Number of years in	1	2	3	4	5	6	7	8
the program								
Operations and	\$180	\$361	\$541	\$722	\$902	\$902	\$902	\$902
Maintenance (yearly,								
cumulative)								
Capital Cost (yearly)	\$361	\$361	\$361	\$361	\$361			
Annual Costs per	\$541	\$722	\$902	\$1,082	\$1,263	\$902	\$902	\$902
year (Capital +								
Operation and								
Maintenance)								

Table 12. Costs of retrofitting the catch basin inserts. (Dollars in thousands)

2. Full Capture Vortex Separation Systems (VSS)

Permanent structural devices can be used to trap gross pollutants for monitoring purposes as well as implementation. Among those "litter control devices" are structural vortex separation systems (VSS), floating debris traps, end-of-pipe nets and trash racks. VSS units appear to be among the best alternatives to evaluate or remove the amount of trash generated throughout a particular drainage area.

An ideal way to capture trash deposited into a storm drain system would be to install a VSS unit. This device diverts the incoming flow of storm water and pollutants into a pollutant separation and containment chamber. Solids within the separation chamber are kept in continuous motion, and are prevented from blocking the screen so that water can pass through the screen and flow downstream. This is a permanent device that can be retrofitted for oil separation as well. Studies have shown that VSS systems remove virtually all of the trash contained in the treated water. The cost of installing a VSS is assumed to be high, so limited funds will place a cap on the number of units which can be installed during any single fiscal year.

The point sources area is approximately 11,722 acres. The following table provides capacities and the associated costs of various sizes of VSS. Staff assumes the cost of yearly servicing of a VSS unit to be \$2000.

Capacity	Acres (average)	Unit Capital Cost	Number of devices needed on urban portion of watershed	Capital costs	Yearly costs for servicing all devices
1 to 2 cfs	5	\$12,800	2344	\$30,003,200	\$4,688,000
6 to 8 cfs	30	\$45,000	390	\$17,550,000	\$780,000
19 to 24 cfs	100	\$90,000	117	\$10,530,000	\$234,000

Table 13. Costs Associated with VSS

Table 13 and 14 compare the estimated costs of retrofitting the point source areas with low capacity VSS (1 to 2 cfs) and large capacity VSS (19 to24 cfs), given that VSS will be installed within the first five years after the effective date of this TMDL.

Number of years in	1	2	3	4	5	6	7	8
the program								
Units Installed	468	468	468	468	468			
Operations and	\$936	\$1,872	\$2,808	\$3,744	\$4,680	\$4,680	\$4,680	\$4,680
Maintenance (yearly, cumulative)								
Capital Cost (yearly)	\$5,990	\$5,990	\$5,990	\$5,990	\$5,990			
Annual Costs per	\$6,926	\$7,862	\$8,798	\$9,734	\$10,670	\$4,680	\$4,680	\$4,680
year (Capital + Operation and Maintenance)								

Table 14. Costs Associated with Low Capacity Vortex Gross Pollutant Separation Systems. (Dollars in thousands)

Number of years in	1	2	3	4	5	6	7	8
the program								
Units Installed	23	23	23	23	23			
Operations and	\$46	\$92	\$138	\$184	\$230	\$230	\$230	\$230
Maintenance (yearly,								
cumulative)								
Capital Cost (yearly)	\$2,070	\$2,070	\$2,070	\$2,070	\$2,070			
Annual Costs per	\$2,116	\$2,162	\$2,208	\$2,254	\$2,300	\$230	\$230	\$230
year (Capital +								
Operation and								
Maintenance)								

Table 15. Costs Associated with Large Capacity Vortex Gross Pollutant Separation Systems. (Dollars in thousand)

Outfitting a large drainage with a number of large VSS systems may be less costly than using a larger number of small VSS systems. Maintenance costs decrease dramatically as the

size of the system increases. Topographical and geotechnical considerations also should come into play when choosing VSS systems or other structural systems or devices.

3. End of Pipe Nets

"Release nets" are a relatively economical way to monitor trash loads from municipal drainage systems. However, in general, they can only be used to monitor or intercept trash at the end of a pipe and are considered to be partial capture systems, as the nets are usually sized at a 1/2" to 1" mesh. These nets are attached to the end of pipe systems. The nets remain in place on the end of the drain until water levels upstream of the net rise sufficiently to release a catch that holds the net in place. The water level may rise from either the bag being too full to allow sufficient water to pass, or from a disturbance during very high flows. When the nets release they are attached to the side of the pipe by a steel cable and as they are washed downstream (a yard or so) are tethered off so that no pollutants from within the bags are washed out.

Preliminary observations suggest that the nets rarely fill sufficiently to cause the bags to release. And therefore, if they are cleaned after a storm event, the entire quantity of material is captured and can be measured for monitoring purposes using two bags per trap. This makes it easy to replace the full or partially full bag with an empty one, so that the first bag can be taken to a laboratory for analysis without manual handling of the material it contains.

The nets are valid devices because of the ease of maintenance and also because the devices can be relocated after a set period at one location (provided the pipe diameters are the same). With limited funding, installation could be spread over several land uses and lead to valuable monitoring results.

Because the devices require attachment to the end of a pipe, this can severely reduce the number of locations within a drainage system that can be monitored. In addition, these nets cannot be installed on very large channels (7 feet in diameter is the maximum). Thus costs shown in Table 15 are given per pipe, and no drainage coverage is given.

Pipe Size	Release nets (cost estimates)
End of 3 ft pipe	\$10,000
End of 4 ft pipe	\$15,000
End of 5 ft pipe	\$20,000
In 3 ft pipe network	\$40,000
In 4 ft pipe network	\$60,000
In 5 ft pipe network	\$80,000

Table 16. Sample Costs for End of Pipe Nets

4. Cost Consideration – Minimum Frequency Trash Assessment and Collection

This section provides a brief estimate of costs to comply with the minimum frequency trash Assessment and Collection for nonpoint source responsible parties. The cost estimate is based on the Minimum Frequency of Assessment and Collection on the daily bases including weekends.

It is also assumed that the personnel for trash assessment and collection will be employed by one of the agencies that provide services to the area of Machado Lake. As such, equipment and vehicles are available and costs for these items are assumed to be included in the estimate below. It is also assumed that a single person can conduct the complete trash assessment and collection in four hours at each cleanup. Consequently, the total time per year to conduct the Minimum Frequency of Assessment and Collection is 182.5 days.

Assuming a burdened hourly rate of \$37.50 per hour, the estimated annual costs to the minimum frequency trash assessment and collection is \$54,600 for Machado Lake.

5. Cost Comparison

A comparison of costs between strategies based on catch basin inserts (CBIs), low capacity VSS, high capacity VSS systems, and enforcement of litter laws is presented in Table 16. This comparison was completed for a trash TMDL in the Los Angeles River watershed. Staff assumes the relative magnitude of the costs for the different options is applicable for the Machado Lake TMDL, with an addition of the cost resulting from minimum frequency trash assessment and collection.

	CBI only	Low capacity VSS Units		Minimum Frequency Trash Assessment and Collection	Enforcement of Litter Laws ¹
Cumulative capital costs over 8 years	\$1.8	\$30.0	\$10.4	\$0	\$0
Cumulative maintenance and capital costs after 8 years	\$7.2	\$58.0	\$11.7	\$0.44	\$0
Annual servicing costs after full implementation	\$0.9	\$4.7	\$0.23	\$0.05	\$0

¹ Revenues from fines assessed to offset increased law enforcement cost. The cost of a database system used to calculate trash discharges estimated to be less than \$250,000.

July 11, 2007 45

Table 17. Cost Comparison (amounts in millions)

Trash abatement in the Machado Lake will differ depending on the options selected by the responsible jurisdictions.

XIII. Bibliography

Allison, R.A., Chiew, F.H.S., and McMahon, T.A. (1998) A Decision-Support-System for Determining Effective Trapping Strategies for Gross Pollutants. Cooperative Research Centre for Catchment Hydrology. Victoria.

Allison, R.A., Walker, T.A., Chiew, F.H.S., O'Neill, I.C., McMahon, T.A. (1998) From Roads to Rivers, Gross Pollutant Removal From Urban Waterways. Cooperative Research Centre for Catchment Hydrology. Victoria.

California Department of Fish and Game, California Natural Diversity Database, updated October 2006. http://www.dfg.ca.gov/bdb/html/cnddb_info.html Original Access November 15, 2006.

California State Water Resources Control Board, Environmental Protection Agency, Policy for Implementation and Enforcement of the Nonpoint Source Pollution Control Program, May 2004.

California Water Boards. (2007) A Rapid Trash Method Applied to Waters of the San Francisco Bay Region: Trash Measurement in Streams. Surface Water Ambient Monitoring Program.

Danza, Jim. (1994) Water Quality and Beneficial Use Investigation of the Los Angeles River: Prospects for Restored Beneficial Uses. Masters Thesis, California State University. Fullerton.

Durrum, Emmett: The Control of Floating Debris in an Urban River. In Marine Debris: Sources, Impacts, and Solutions, Coe, James and Rogers, Donald, Eds. New York: Springer-Verlag, 1997.

Garrett, K.L. (1993) The Biota of the Los Angeles River. Los Angeles County Natural History Museum.

Laist, D.W., and Liffmann, M., 2000. Impacts of Marine Debris: Research and Management Needs. Issue papers of the International Marine Debris Conference. Aug. 6-11, 2000. Honolulu, HI, pp16-29.

Long Beach, Memorandum from Geoffrey Hall, Parks, Recreation and Marine, to Ed Putz, City Engineer.

Los Angeles County, Department of Public Works, Precipitation Report at Munz Valley Ranch for Water Year from October 1, 2004 through September 30, 2005. http://www.ladpw.org/wrd/report/0405/precip. Original Access on October 26, 2006

Los Angeles County, An Ordinance Amending Title 20 – Utilities of the Los Angeles County

Code, Adopted by Board of Supervisors on January 9, 2007.

Los Angeles Regional Water Quality Control Board, Conditional Waiver of Waste Discharge Requirements fro Discharges from Irrigated Land within the Los Angeles Region, 2005

Los Angeles Regional Water Quality Control Board, State of the Watershed – Report on Surface Water Quality, The Dominguez Channel Watershed, April 2006.

Los Angeles Regional Water Quality Control Board, Water Quality Control Plan – Basin Plan for the Coastal Watersheds of Los Angeles and Ventura Counties, June 1994.

Lund, L.J., Anderson, M.A., and Amrhein, C. (December 1994), Evaluation of Water Quality for Selected Lake in the Los Angeles Hydrologic Basin, Department of Soil and Environmental Sciences, University of California, Riverside.

Moore, C.J. (Algalita Marine Research Foundation), Moore, S.L., Leecaster, M.K., and Weisberg, S.B.(Southern California Coastal Water Research Project) Marine Debris in the North Pacific Gyre, 1999, with a Biomass Comparison of Neustonic Plastic and Plankton. (In preparation.)

Moore, S. L., D. Gregorio, M. Carreon, S. B. Weisberg, and M. K. Leecaster. In press. Composition and distribution of beach debris in Orange County, California. In: S.B. Weisberg (ed.), Southern California Coastal Water Research Project Annual Report 1999-2000. Southern California Coastal Water Research Project. Westminster, CA.

Moore, S.L. and Allen, M.J. (2000) Distribution of Anthropogenic and Natural Debris on the Mainland Shelf of the Southern California Bight. Marine Pollution Bulletin 40:83-88.

Pennsylvania State, Department of Environmental Protection, Lake Erie Cleanup Inventories, Clears 7,700 Pounds of Trash from Shoreline, October 5, 2006. Http://www.depweb.state.pa.us/news/cwp

Ribic, C.A., Johnson, S.W., and Cole, C.A. (1997) Distribution, Type Accumulation, and Source of Marine Debris in the United States, 1989-1993. Pp. 35-47 in: Coe, J.M., and Rogers, D.B. (eds.), Marine debris: Sources, impacts, and solutions. Springer-Verlag. New York, NY.

Saint, P.K., Hanes, T.L., Lloyd, W.J., Waterbodies, Wetlands and their Beneficial Uses in the Los Angeles Region (July 1993), California State University, Fullerton.

Signal Hill, Comments on the Los Angeles River Trash TMDL and CEQA Document, August 21, 2006.

US Environmental Protection Agency (US EPA) (1992) Plastic Pellets in the Aquatic Environment: Sources and Recommendations. Washington D.C. EPA 842-B-92-010.

US Environmental Protection Agency (US EPA) 2001. Draft Assessing and Monitoring Floatable Debris.

US Environmental Protection Agency (US EPA) 2002. The definition, Characterization and Sources of Marine Debris. Unite 1 of Turning the Tide on Trash, a Learning Guide on Marine Debris.

US Environmental Protection Agency (US EPA) 2006, Region 9 Website, California Nonpoint Source Program, http://www.epa.gov/region09/water/nonpoint/cal/index.html

Walker, T.A., Allison, R.A., Wong, T.H.F., and Wooton, R.M (1999) Removal of Suspended Solids and Associated Pollutants by a CDS Gross Pollutant Trap. Cooperative Research Centre for Catchment Hydrology. Victoria.

Walker, T.A., Wong, T.H.F. (1999) Effectiveness of Street Sweeping for Stormwater Pollution Control, Technical Report, Report 99/8, December 1999. Cooperative Research Centre for Catchment Hydrology. Victoria.

XIV. Appendix I

The land use classification was developed by Aerial Information Systems as a modified Anderson Land Use Classification and originally included 104 categories. The land use coverages were donated for GIS library use by Southern California Association of Governments (SCAG), and show land use for 2005. The coverages were map-joined into a single coverage by Teale Data Center. The Regional Board layers were aggregated from the TDC coverage into the land uses shown above.

Critical land uses were mapped regardless of resolution limits. Critical land use units below 1 acre in size were mapped as 1-acre units.

Land Uses	Description and subcategories of Each Land Use
High Density	High density single family residential and all multi family residential, mobile
Residential	homes, trailer parks and rural residential high density.
Low Density	Under 2 units per acre.
Residential	
Public	government centers, police and sheriff stations, fire stations, medical health
Facilities	care facilities, religious facilities large enough to be distinguished on an aerial
	photograph, libraries, museums, community centers, public auditoriums,
	observatories, live indoor and outdoor theaters, convention centers which
	were built prior to 1990, communication facilities, and utility facilities
	(electrical, solid waste, liquid waste, water storage and water transfer, natural
	gas and petroleum)
Education	Preschools and daycare centers, elementary schools, high schools, colleges
	and universities, and trade schools, including police academies and fire
	fighting training schools.
Transportation	Airports, railroads, freeways and major roads (that meet the minimum
	mapping resolution of 2.5 acres), park and ride lots, bus terminals and yards,
	truck terminals, harbor facilities, mixed transportation and mixed
	transportation and utility.
Mixed Urban	Mixed commercial, industrial and/or residential, and areas under construction
	or vacant in 1990.
Open Space	Golf courses, local and regional parks and recreation, cemeteries, wildlife
and Recreation	preserves and sanctuaries, botanical gardens, beach parks.
Agriculture	Orchards and vineyards, nurseries, animal intensive operations, horse ranches.
Water	Open waterbodies, open reservoirs larger than 5 acres, golf course ponds,
	lake, estuaries, channels, detention ponds, percolation basins, flood control
	and debris dams.

XV. Appendix II

This table shows the square mileage for "high density residential", "low density residential", "commercial", "industrial", "public facilities", "education", "military", "transportation", "mixed urban", "open space", "agriculture", and "water" land uses for every city and incorporated area in the watershed. The "water" land use of water is itself a nonpoint source of trash, and will therefore receive a combined Load Allocation. For cities that are only partially located on the watershed, the square mileage indicated is for the portion located in the watershed.

SQUARE MILEAGE ESTIMATED FOR EACH LAND USE FOR CITIES IN THE WATERSHED, AND FOR UNINCORPORATED AREAS.

Responsible Jurisdiction	High Density Residential	Low Density Residential	Commercial	Industrial	Public Facilities	Education	Military	Transpor- tation	Mixed Urban	Open Space and Parks	Agriculture	Water	Total for all classes
Carson	0.96	0.00	0.12	0.10	0.35	0.03	0.00	0.05	0.00	0.16	0.07	0.00	1.84
Lomita	1.45	0.00	0.27	0.01	0.04	0.05	0.01	0.01	0.00	0.01	0.00	0.00	1.84
Los Angeles City	1.61	0.00	0.25	0.35	0.08	0.24	0.02	0.03	0.01	0.57	0.00	0.06	3.24
Los Angeles County	1.28	0.00	0.14	0.13	0.01	0.05	0.00	0.04	0.00	0.28	0.02	0.00	1.96
Palos Verdes Estates	0.35	0.00	0.00	0.00	0.02	0.00	0.00	0.00	0.00	0.05	0.00	0.00	0.42
Rancho Palos Verdes	0.81	0.12	0.01	0.00	0.04	0.06	0.00	0.00	0.00	0.15	0.00	0.00	1.18
Redondo Beach	0.00	0.00	0.00	0.00	0.00	0.00	0.00	0.00	0.00	0.00	0.00	0.00	0.00
Rolling Hills	0.04	0.52	0.00	0.00	0.00	0.00	0.00	0.00	0.00	0.36	0.02	0.00	0.94
Rolling Hills Estates	0.91	0.02	0.16	0.08	0.04	0.11	0.00	0.00	0.00	0.46	0.03	0.00	1.81
Torrance	4.53	0.00	1.32	0.46	0.18	0.29	0.00	0.49	0.04	0.40	0.01	0.04	7.77
Totals	11.94	0.67	2.28	1.13	0.75	0.83	0.04	0.63	0.05	2.44	0.16	0.10	21.02

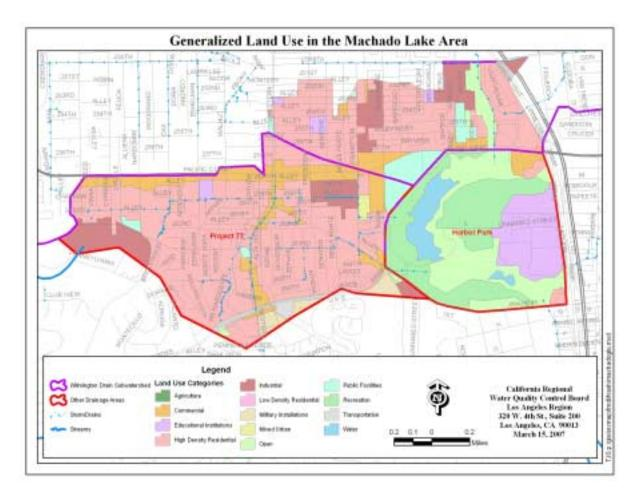
XVI. Appendix III

The table and figure below show the Waste Load and Load Allocations for trash per land use in each city base on square mileage. Waste Load Allocations are assigned to point source areas including high and low density residential, commercial, industrial, public facilities, education, military, transportation, and mixed urban land uses. Others of open space, agriculture, and water land uses are considered as nonpoint sources and assigned with Load Allocation. For cities that are only partially located on the watershed, the square mileage indicated is for the portion located in the watershed.

WASTE LOAD ALLOCATIONS FOR TRASH PER LAND USE IN EACH CITY (GALLONS OF UNCOMPRESSED VOLUME)

Responsible Jurisdiction	High Density Residential	Low Density	Commercial	Industrial	Public Facilities	Education	Military	Transpor- tation	Mixed Urban	Open Space	Agricul ture	Water	Total for all classes
		Resident- ial								and Parks			
Carson	5129.30	0.00	662.41	509.14	1840.62	157.01	0.00	362.54	0.00	104.79	44.17	0.00	8809.98
Lomita	7711.79	0.00	1442.08	51.41	187.70	251.88	57.02	71.19	0.00	8.14	1.42	0.00	9782.64
Los Angeles City	8601.04	0.00	1359.10	1880.69	430.19	1275.52	130.47	219.43	60.15	364.97	0.00	36.81	14358.39
Los Angeles County	6803.69	2.30	739.11	694.73	64.19	291.63	0.00	289.14	0.00	179.68	12.95	0.00	9077.43
Palos Verdes Estates	1877.53	2.65	0.00	0.00	96.16	0.00	0.00	0.00	0.00	31.54	3.11	0.00	2010.99
Rancho Palos Verdes	4302.33	638.77	70.86	0.00	214.76	300.73	0.00	0.00	0.00	94.90	0.00	0.00	5622.34
Redondo Beach	7.10	0.00	0.00	0.00	11.06	0.00	0.00	0.00	0.00	0.00	0.00	0.00	18.16
Rolling Hills	203.59	2789.26	0.00	0.00	8.25	14.38	0.00	0.06	0.00	227.45	11.37	0.00	3254.35
Rolling Hills Estates	4864.35	131.53	848.96	424.35	229.64	574.90	0.00	0.00	0.00	292.92	19.63	0.00	7386.28
Torrance	24175.13	0.00	7048.16	2444.64	942.08	1552.16	26.42	3273.47	198.97	258.92	7.53	27.40	39954.89
Totals	63675.85	3564.49	12170.67	6004.96	4024.66	4418.21	213.91	4215.84	259.13	1563.33	100.18	64.22	100275.44

Calculations of surface area of each land use category were based on the information provided by The Southern California Aerial Land Use Consortium, 1993 Land Use Classification



XVII. Definitions

The definitions of terms as used in this TMDL are provided as follows:

Beneficial Uses. Beneficial Uses form the cornerstone of water quality protection under the Basin Plan. Once beneficial uses are designated, appropriate water quality objectives can be established and programs that maintain or enhance water quality can be implemented to ensure the protection of beneficial uses. The designated beneficial uses, together with water quality objectives (referred to as criteria in federal regulations), form water quality standards. Such standards are mandated for all waterbodies within the state under the California Water Code. In addition, the federal Clean Water Act mandates standards for all surface waters, including wetlands. Beneficial uses for waterbodies of Machado Lake are listed and defined below:

Municipal and Domestic Supply (MUN)

Uses of water for community, military, or individual water supply systems including, but not limited to, drinking water supply.

Water Contact Recreation (REC-1)

Uses of water for recreational activities involving body contact with water, where ingestion of water is reasonably possible. These uses include, but are not limited to, swimming, wading, water-skiing, skin and scuba diving, surfing, white water activities, fishing, or use of natural hot springs.

Non-contact Water Recreation (REC-2)

Uses of water for recreational activities involving proximity to water, but not normally involving body contact with water, where ingestion of water is reasonably possible. These uses include, but are not limited to, picnicking, sunbathing, hiking, beachcombing, camping, boating, tidepool and marine life study, hunting, sightseeing, or aesthetic enjoyment in conjunction with the above activities.

Warm Freshwater Habitat (WARM)

Uses of water that support warm water ecosystems including, but not limited to, preservation or enhancement of aquatic habitats, vegetation, fish, or wildlife, including invertebrates.

Wildlife Habitat (WILD)

Uses of water that support terrestrial ecosystems including, but not limited to, preservation and enhancement of terrestrial habitats, vegetation wildlife (e.g., mammals, birds, reptiles, amphibians, invertebrates), or wildlife water and food sources.

Rare, Threatened, or Endangered Species (RARE)

Uses of water that support habitats necessary, at least in part, for the survival and successful maintenance of plant or animal species established under state or federal law as rare, threatened, or endangered.

Wetland Habitat (WET)

Uses of water that support wetland ecosystems, including, but not limited to, preservation or enhancement of wetland habitats, vegetation, fish, shellfish, or wildlife, and other unique wetland functions which enhance water quality, such as providing flood and erosion control, stream bank stabilization, and filtration and purification of naturally occurring contaminants.

Best Management Practices (BMPs). BMPs are the practice or combination of practices that are determined to be the most effective, practicable means of preventing or reducing the amount of pollution generated by point and nonpoint sources to a level compatible with water quality goals (including technological, economic, and institutional considerations). BMPs are defined in 40 CFR 122.2 as schedules of activities, prohibitions of practices, maintenance procedures, and other management practices to prevent or reduce the pollution of waters of the United States. In this TMDL, two general categories of structural BMPs and non-structural BMPs are discussed as possible means to reach "zero" trash goal.

<u>Full Capture Device</u>. A full capture system is any single device or series of devices that traps all particles retained by a 5 mm mesh screen and has a design treatment capacity of not less than the peak flow rate Q resulting from a one-year, one-hour storm in the subdrainage area. Rational equation is used to compute the peak flow rate: $Q = C \times I \times A$, where Q = design flow rate (cubic feet per second, cfs); C = runoff coefficient (dimensionless); C = design rainfall intensity (inches per hour, as determined per the rainfall isohyetal map in Figure A), and C = design rainfall and C = design rainfall

<u>Baseline Load Allocation</u>. The Baseline Load Allocation is analogous to the Baseline Waste Load Allocation for point sources, instead it is for nonpoint sources. Baseline Load Allocation is derived from the existing data, i.e. trash types and quantities, collected by responsible jurisdictions for various land uses. The progressive reductions in the Load Allocation will be determined based on the Baseline Load Allocation.

Baseline Waste Load Allocation. The Baseline Waste Load Allocation is the Waste Load Allocation assigned to a responsible jurisdiction before reductions are required. The progressive reductions in the Waste Load Allocations could be based on a percentage or variable percentages of the Baseline Waste Load Allocation. The Baseline Waste Load Allocation was calculated based on the annual average amount of trash discharged to the storm drain system from a representative sampling of land use areas, as determined during the Trash Monitoring and Reporting Plan.

_

² The isohyetal map may be updated by the Los Angeles County hydrologist to reflect additional rain data. Updates published by the Los Angeles County Department of Public Works are prospectively incorporated by reference into this TMDL and accompanying Basin Plan amendment.

<u>Monitoring Entity</u>. The Monitoring Entity is the responsible jurisdiction or one of multiple responsible jurisdictions and/or co-responsible jurisdictions that has been authorized by all the other affected responsible jurisdictions or co-responsible jurisdictions to conduct baseline monitoring on their behalf.

<u>Nonpoint Source.</u> It refers to diffuse, widespread sources of pollution. These sources may be large or small, but are generally numerous throughout a watershed. Nonpoint Sources include but are not limited to urban, agricultural, or industrial areas, roads, highways, construction sites, communities served by septic systems, recreational boating activities, timber harvesting, mining, livestock grazing, as well as physical changes to stream channels, and habitat degradation. NPS pollution can occur year round any time rainfall, snowmelt, irrigation, or any other source of water runs over land or through the ground, picks up pollutants from these numerous, diffuse sources and deposits them into rivers, lake, and coastal waters or introduces them into ground water.

<u>Responsible jurisdiction</u>. The term "responsible jurisdiction" refers to any responsible jurisdiction or co-responsible jurisdiction of a stormwater permit.

<u>Point Source</u>. The term "point Source" means any discernible, confined and discrete conveyance, including but not limited to any pipe, ditch, channel, tunnel, conduit, well, discrete fissure, container, rolling stock, concentrated animal feeding operation, or vessel or other floating craft, from which pollutants are or may be discharged. This term does not include agricultural storm water discharges and return flows from irrigated agriculture.

<u>Trash</u>. In this document, we are defining "trash" as man-made litter, as defined in California Government Code Section 68055.1(g):

"Litter means all improperly discarded waste material, including, but not limited to, convenience food, beverage, and other product packages or containers constructed of steel, aluminum, glass, paper, plastic, and other natural and synthetic materials, thrown or deposited on the lands and waters of the state, but not including the properly discarded waste of the primary processing of agriculture, mining, logging, sawmilling or manufacturing."

For purposes of this TMDL, we will consider trash to consist of litter and particles of litter, including cigarette butts. These particles of litter are referred to as "gross pollutants" in European and Australian scientific literature. This definition excludes sediments, and it also excludes oil and grease, and vegetation, except for yard waste that is illegally disposed of in the storm drain system. Additional TMDLs for sediments³ and oil and grease may be required at a later date.

_

³ Sediments which may be addressed in a separate TMDL are natural particulate matters such as silt and sand. Sediments result from erosion and are deposited at the bottom of a stream. Sediments do not refer to the decomposition of settleable litter into small particulate matters, which this TMDL is trying to prevent.

<u>Urbanized Portion of the Watershed</u>. For the purposes of this TMDL, the urban portion of the watershed includes the sum of total areas of the incorporated cities and the partial unincorporated portion, which comprise of high and low density residential, commercial, industrial, mixed urban areas in Los Angeles County.⁴ The estimated areas of the "urbanized" portion of the watershed are summarized in the Appendix II.⁵ The remainder of the watershed is made up of the Angeles National Forest, agriculture and other open space.

⁴ The Regional Board recognizes that some areas within the unincorporated sections of Los Angeles County are actually suburban or rural.

County are actually suburban or rural.

⁵ As determined by the Regional Board from GIS mapping. (Other minor differences in figures are due to rounding.)